



# HYDRO POTENTIAL IN PAKISTAN




PAKISTAN WATER AND POWER DEVELOPMENT AUTHORITY

# بنم (لالهِ (لرَّحْسِ (لرِّحِيْمِ



And We have made from water Every living thing Al-Quran (21:30)

#### Hydro Potential in Pakistan



Energy and water are the prime movers of human life. Though deficient in oil and gas, Pakistan has abundant water and other energy sources like hydel power, coal, wind and solar power.

The country situated between the Arabian Sea and the Himalayas, Hindukush and Karakoram Ranges has great political, economic and strategic importance. The total primary energy use in Pakistan amounted to 60 million tons of oil equivalent (mtoe) in 2006-07. The annual growth of primary energy supplies and their per capita availability during the last 10 years has increased by nearly 50%. The per capita availability now stands at 0.372 toe which is very low compared to 8 toe for USA for example.

The World Bank estimates that worldwide electricity production in percentage for coal is 40, gas 19, nuclear 16, hydro 16 and oil 7. Pakistan meets its energy requirement around 41% by indigenous gas, 19% by oil, and 37% by hydro electricity. Coal and nuclear contribution to energy supply is limited to 0.16% and 2.84% respectively with a vast potential for growth.

The Water and Power Development Authority (WAPDA) is vigorously carrying out feasibility studies and engineering designs for various hydropower projects with accumulative generation capacity of more than 25000 MW. Most of these studies are at an advance stage of completion. After the completion of these projects the installed capacity would rise to around 42000 MW by the end of the year 2020. Pakistan has been blessed with ample water resources but could store only 13% of the annual flow of its rivers. The storage is fast depleting due to sedimentation. In contrast US has developed 497% storage capacity of annual flow of River Colorado; Egypt possesses 281% of River Nile and India 35% on Sutlej-Bias Basin. All these statistics warrant construction of number of reservoirs to enhance availability of water which stands at 1070 cubic meter per capita. Anything below 1000 cubic meter tantamounts to a crisis situation. The hydropower potential in Pakistan is over 100,000 MW with identified sites of 55000 MW. Currently, studies under way include Diamer Basha (4500 MW), Bunji (7100 MW) and Kohala (1100 MW) amongst many others.

Pakistan with 185 billion tons of coal reserves, the fourth largest in the world, is under utilizing this resource. In the overall energy mix, the share of coal power is only 7% as compared to world average of 40%. Coal is the main source for producing cheaper electricity and the Government has decided to enhance the share of coal in the overall energy mix of upto 18% in 2030. The Government is striving hard to minimize the gap between consumption and generation of electricity at affordable rate.

The Government Power Policies of 1995 and 2002 have encouraged many private sector foreign and local investment through the Independent Power Producers (IPPs).

Muhammad Imtiaz Tajwar Secretary WAPDA

#### **CONTENTS**

DESCRIPTION	PAGE
Water and Power Sector Development	01
Pakistan's Hydropower Potential	03
River-wise Summary	03
Hydel Stations in Operation	04
Hydropower Projects under construction	04
Hydropower Projects Which Can Be Undertaken For Implementation during Next Five Years	05
HYDROPOWER PROJECTS	06
Diamer Basha Dam Project	08
Transmission Scheme for Dispersal of Power from Diamer-Basha Hydropower Project to Major Load Centres in the National Grid	13
Tarbela 4 <sup>th</sup> Extension	14
Transmission Scheme for Dispersal of Power from Tarbela 4 <sup>th</sup> Ext Hydropower Project to Gatti Faisalabad	14
Kohala Hydropower Project	15
Transmission Scheme for Dispersal of Power from Kohala Hydropower Project to Gujranwala	15
Munda Dam Project	16
Transmission Scheme for Dispersal of Power from Munda Dam Project to Peshawar	16
Kurram Tangi Dam Multipurpose Project	17
Bunji Hydropower Project	18
Transmission Scheme for Dispersal of Power from Bunji Hydropower Project to Major Load Centres in the National Grid	18
Keyal Khwar Hydropower Project	<u> </u>
Golen Gol Hydropower Project	20
Dasu Hydropower Project	21
Lower Spat Gah Hydropower Project	22
Lower Palas Valley Hydropower Project	23
Akhori Dam Project	24
Thakot Hydropower Project	25
Pattan Hydropower Project	26
Phandar Hydropower Project	27
Basho Hydropower Project	28
Lawi Hydropower Project	29
Harpo Hydropower Project	30
Yulbo Hydropower Project	31
Shyok Dam Project	32
Tungus Hydropower Project	33
Skardu Dam Project	34

DESCRIPTION	PAGE
Dudhnial Hydropower Project	35
Suki Kinari Hydropower Project	36
Trappi Hydropower Project	37
Matiltan Hydropower Project	38
Mahl Hydropower Project	39
Gulpur Hydropower Project	40
Kotli Hydropower Project	41
Transmission Scheme for dispersal of power from Neelum- Jhelum Hydroelectric Project to 500 kV Gakhar Grid Gujranwala	42
Ultra Mega Power Project/Park	43
Repair & Maintenance/Rehabilitation of Mangla, Tarbela & Warsak Hydel Power Stations	44
REGIONAL DAMS	47
Winder Dam Project	48
Darawat Dam Project	49
Ghabir Dam Project	50
Tank Zam Dam Project	51
Naulong Dam Project	52
Hingol Dam Project	53
Garuk Dam Project	54
Pelar Dam Project	55
Nai Gaj Dam Project	56
Bara Multipurpose Dam Project	57
Daraban Dam Project	58
Papin Dam Project	59
Sukleji Dam Project	60
Treatment of Effluent Water of RBOD (Pilot Project)	61
Canal Lining	62
Implementation Schedule/Financing Requirements	63
Existing Installed Generation Capacity	63
Peak Demand Projections (2009-2030)	64
Demand Forecast (2009-2030)	64

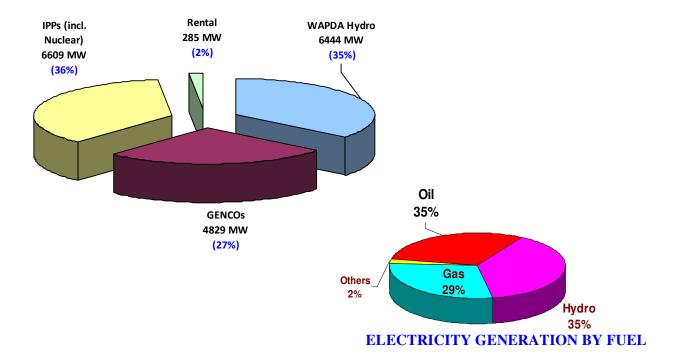
#### WATER AND POWER SECTOR DEVELOPMENT

- Irrigated agriculture is the backbone of Pakistan's economy. The agriculture sector is the major user of water and its consumption will continue to dominate the water requirements. Direct rainfall contributes less than 15 percent of the water supplied to the crops. The major user of water for irrigation is the Indus Basin Irrigation System. About 105 Million Acres Feet (MAF) out of 155 MAF of surface water is being diverted annually for irrigation while around 48 MAF is pumped from groundwater.
- Pakistan has a total 196.72 MA area out of that 72.70 is cultivable. The cultivated area (Irrigated & Barani) has come to 52.31 MA, whereas 47.62 MA is area under all sort of irrigation sources. (27 MA is the area under canal irrigation).
- With large cultivable land base of 77 Million Acres (MA) of which only 27 MA are canal commanded, Pakistan still has the additional potential of bringing about 20.39 MA of virgin land under irrigation.
- With increased population, Pakistan is fast heading towards a situation of water shortage Per capita surface water availability was 5260 cubic meters in 1951when population was 34 million, which reduced to 1038 cubic meter in 2010 when the estimated population is 172 million. The minimum water requirement to being a "water short country "is 1,000 cubic meters. In the year 2012, Pakistan will have reached the stage of" acute water shortage"
- According to the 1960 Indus Water Treaty, signed between India and Pakistan with the good offices of World / Bank, India was allowed exclusive rights to use waters of Ravi, Sutlej and Beas rivers, whereas the waters of Western Rivers, Indus, Jhelum and Chenab were assigned to Pakistan. Under the 1960 Treaty, the Indus Basin Replacement Works comprising two major dams, 5 barrages and 8 link canals were constructed to alleviate the problems. However, due to excessive sediment inflows in the river water, all the three storages (Tarbela, Mangla, Chashma) are rapidly loosing their capacities. By the year 2025, these storages would loose 37% (6.27 MAF) of their capacity, which virtually means loss of one mega storage project.
- An annual average of over 35.2 MAF escapes below Kotri varying from 9 MAF to 92 MAF. However this surplus water in the river system is available in about 70-100 days of summer only. To save and utilize available water, construction of additional storage facilities is essential for sustainable irrigated agriculture, which supports about 70% of the population of Pakistan.
- National demand of electricity has been and would keep on growing rapidly. Based on the present generation capacity, the hydel:thermal mix in the country is 34:66, which is almost the reverse of an ideal hydel thermal mix, which should be 70:30 for overall economic development of the Pakistan. Though induction of thermal generation initially helped in overcoming load shedding, it resulted in substantial increase in power tariff. Therefore, a sizeable injection of cheap hydropower through multipurpose storages is a viable option to keep the cost of electricity within affordable limits.
- To facilitate the process of economic development and to ensure greater social stabilization in Pakistan, it is imperative that employment creation and poverty reduction issues are addressed on priority. Additional water storages and power generation would form the basis of this strategy during the next decade.
- At present the rated electric power generating capacity in Pakistan is only 18000 MW with the demand growing at 10% annually. The average per capita consumption is only 482 units. Power shortage in the industrial, agricultural and domestic sectors has been evident for the past few years with the shortage assuming critical proportions last year. The water shortage is even more acute. To feed a population of nearly 172 million people, existing water storage capacity of 15 Million Acre Feet (MAF) needs to be tripled

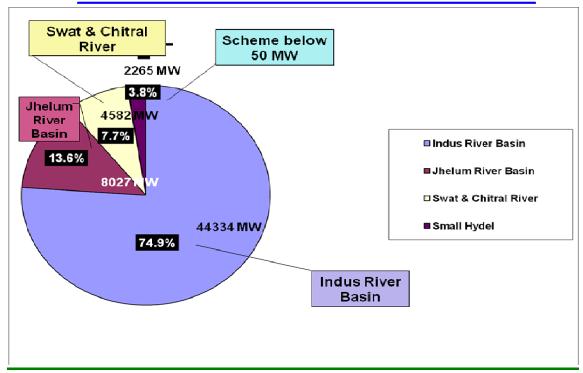
in the years ahead so that the remaining 20 million acres of cultivable land can be brought under plough. Water conservation and increased water productivity must also be encouraged.

- It is an economically unsustainable fact that the total water storages capacity in the country is only 15 MAF representing 13% of the total annual flows of 136 MAF. Countries in Asia, Africa and the Americas have a storage capacity many times greater. To address this problem the Government of Pakistan (GoP) is developing feasibility and detailed engineering studies for nearly 20 MAF of water storage and 25,000 MW of hydel power. This is apart from thermal power being developed by the private sector, Independent Power Producers (IPPs) and the Government.
- To achieve the above objectives the GoP through WAPDA and the private sector plans to concentrate on the following water and power projects in the next few years: (i) Construction of large dams including Diamer-Basha Dam for Public/Private Partnership (ii) Construction of Hydropower Projects (iii) Construction of Medium/ Small Water Storage Dams (iv) Construction of Canals (v) Construction of Transmission Lines for dispersal of Power from Hydropower Project to Load Centres of National Grid. These projects would create additional water storages, generate cheap indigenously developed electricity and prevent flood damages. All these measures would also ensure food security, employment generation and above all poverty alleviation.

#### **EXISTING INSTALLED GENERATION CAPACITY**



#### **PAKISTAN'S HYDROPOWER POTENTIAL**



# SUMMARY OF HYDROPOWER POTENTIAL (RIVERWISE)

Sr. No.	River/ Tributary	Power (MW)
Α	Hydropower Projects above 50 MW	
1	Indus River	38608
2	Tributaries of Indus in Gilgit-Baltistan	1698
3	Tributaries of Indus in Khyber-Pakhtunkhwa	4028
	Sub Total (1-3)	44334
4	Jhelum River	4341
5	Kunhar River	1455
6	Neelum River & its Tributaries	1769
7	Poonch River	462
	Sub Total (4-7)	8027
8	Swat River & its Tributaries	2297
9	Chitral River & its Tributaries	2285
	Sub Total (8-9)	4582
	Total A	56943
В.	Hydropower Projects below 50 MW	
1	On Tributaries	1591
2	On Canals	674
	Total B	2265
	TOTAL (A+B)	59208

#### **HYDEL STATIONS IN OPERATION**

S#	Project	Storage Capacity (MAF)	Installed Capacity (MW)	Energy Generation (GWh)	Commercial Operation Date
1	Tarbela	6.78	3478	14937	1977-93
2	Mangla	4.46	1000	4687	1967-94
3	Warsak	RoR*	243	1050	1960-81
4	Ghazi Barotha	RoR*	1450	6574	2003-04
5	Chashma Low Head	0.37	184	987	2001
6	Rasul	RoR*	22	37	1952
7	Dargai	RoR*	20	146	1952
8	Malakand	RoR*	20	0	1938-52
9	Nandipur	RoR*	14	29	1963
10	Chichoki Mallian	RoR*	13.2	20	1959
11	Shadiwal	RoR*	13.5	44	1961
12	Others	RoR*	6	29	
	TOTAL	11.61	6464	28536	

# HYDROPOWER PROJECTS UNDER CONSTRUCTION

Sr#	Name of Project	PC-I Cost (Rs. Billion)	Hydropower (MW)	Progress/ Completion
1.	Mangla Dam Raising Mirpur, AJK	62.558	Addl 644 GWh	Substantially completed
2.	Gomal Zam Dam, South Waziristan Agency	12.829	17.4	68.5% Oct 2011
3.	Satpara Dam Skardu	4.806	17.36	92% Nov 2011
4.	KHAN KHWAR Besham, KPK	5.363	72	Substantially Completed Feb 2011 Generation started from Unit 1&2
5	DUBER KHWAR Kohistan, KPK	9.754	130	77% Dec 2011
6.	ALLAI KHWAR – Battagram, KPK	8.578	121	63% Feb 2012
7.	JINNAH HYDROPOWER, Jinnah Barrage	7.680	96	95.5% June 2011
8.	NEELUM JHELUM Neelum, AJK	130	969	21% Oct 2015
	Total	241.159	1422.76	

# HYDROPOWER PROJECTS WHICH CAN BE UNDERTAKEN FOR IMPLEMENTATION DURING NEXT FIVE YEARS

S#	Project	River	Location	Capacity (MW)	Storage (MAF)	Estimated Cost (US\$ Million)	Earliest Project Initiation
1.	Diamer Basha	Indus	GB	4500	8.1	11178	2011
2.	Kurram Tangi	Kurram	FATA/KP K	84	1.2	700	2011
3.	Golen Gol	Chitral	KPK	106	RoR	130	2011
4.	Tarbela 4 <sup>th</sup> Ext.	Indus	KPK	1350	-	826	2011
5.	Munda	Swat	FATA/ KPK	740	1.3	1401	2012
6.	Kohala	Jhelum	AJK	1100	RoR	2400	2012
7.	Bunji	Indus	GB	7100	RoR	6838	2012
8.	Dasu	Indus	KPK	4320	1.15	7807	2014
9.	Others (Bara, Tank Zam Matiltan & Palas Valley etc.)		KPK/GB/ AJK	1500	RoR		2011-2015
10.	Patan	Indus	KPK	2800	-	6000	2018
	Total			~ 24,330	23.75		

#### **HYDROPOWER PROJECTS**

- 1. Diamer Basha Dam Project
- 2. Transmission Scheme for Dispersal of Power from Diamer-Basha Hydropower Project to Major Load Centres in the National Grid
- 3. Tarbela 4<sup>th</sup> Extension
- 4. Transmission Scheme for Dispersal of Power from Tarbela 4<sup>th</sup> Extension Hydropower Project to Gatti Faisalabad
- 5. Kohala Hydropower Project
- 6. Transmission Scheme for Dispersal of Power from Kohala Hydropower Project to Gujranwala
- 7. Munda Dam Project
- 8. Transmission Scheme for Dispersal of Power from Munda Dam Project to Peshawar
- 9. Kurram Tangi Dam Multipurpose Project
- 10. Bunji Hydropower Project
- 11. Transmission Scheme for Dispersal of Power from Bunji Hydropower Project to Major Load Centres in the National Grid
- 12. Keyal Khwar Hydropower Project
- 13. Golen Gol Hydropower Project
- 14. Dasu Hydropower Project
- 15. Transmission Scheme for Dispersal of Power from Dasu Hydropower Project to Major Load Centres in the National Grid
- 16. Lower Spat Gah Hydropower Project
- 17. Lower Palas Valley Hydropower Project
- 18. Akhori Dam Project
- 19. Thakot Hydropower Project
- 20. Pattan Hydropower Project
- 21. Phandar Hydropower Project
- 22. Basho Hydropower Project
- 23. Lawi Hydropower Project
- 24. Harpo Hydropower Project
- 25. Yulbo Hydropower Project
- 26. Suki Kinari Hydropower Project
- 27. Shyok Dam Project
- 28. Trappi Hydropower Project
- 29. Matiltan Hydropower Project
- 30. Mahl Hydropower Project
- 31. Gulpur Hydropower Project
- 32. Kotli Hydropower Project
- 33. Transmission Scheme for Dispersal of Power from Neelum-Jhelum Hydropower Project to Rawat & Gujranwala
- 34. Ultra Mega Power Project/Park
- 35. Rehabilitation of Tarbela, Mangla & Warsak Hydel Power Stations

#### **REGIONAL DAMS**

- 36. Winder Dam Project
- 37. Darawat Dam Project
- 38. Ghabir Dam Project
- 39. Tank Zam Dam Project
- 40. Naulong Dam Project
- 41. Hingol Dam Project
- 42. Garuk Dam Project
- 43. Pelar Dam Project
- 44. Nai Gaj Dam Project
- 45. Bara Multipurpose Dam Project
- 46. Daraban Dam Project
- 47. Papin Dam Project
- 48. Sukleji Dam Project

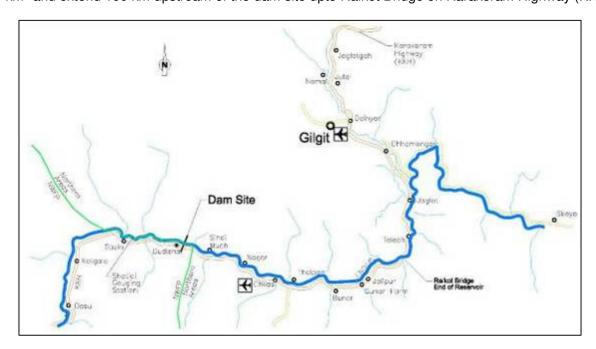
#### **DIAMER BASHA DAM PROJECT**

#### **GENERAL**

Government of Pakistan decided to construct 5 multi-purpose storages in the country during next 10 -12 years. Diamer Basha Dam Project will be undertaken in the first phase. President of Pakistan performed the groundbreaking ceremony of the project. Detailed engineering design of the dam and allied structures is completed and tender documents are ready. Project work is divided into five lots, which would be implemented by contractors through international competitive bidding.

#### THE PROJECT

The project is located on Indus River, about 315 km upstream of Tarbela Dam, 165 km downstream of the Gilgit-Baltistan capital Gilgit and 40 km downstream of Chilas (refer location map). The proposed dam would have a maximum height of 272 m, and impound a reservoir of about 8.1million acre feet (MAF), with live storage of more than 6.4 MAF. Mean annual discharge of Indus River at the site is 50 MAF. Thus the dam will impound 15% of the annual river flow. The dam project would cover an area of 110 km² and extend 100 km upstream of the dam site upto Raikot Bridge on Karakoram Highway (KKH).



The dam is located at the boundary of Gilgit-Baltistan (GB) and Khyber Pakhtunkhwa (KPK) in such a way that the right abutment and the right Power House is in GB while the left bank of the dam and the left Power House is in Khyber Pakhtunkhwa. WAPDA offices and Colony including that of the Consultants shall be in the Thor Nallah Valley in GB while the Contractor's Camp and fabrication yard and workshop shall be in Khyber Pakhtunkhwa

#### NEED OF THE PROJECT

Agriculture is the backbone of Pakistan's economy. Pakistan today is among one of the World's fastest growing population, now estimated as over 150 million. Due to lack of large river regulation capability through sizeable storages, the country is already facing serious shortages in food grains. Given the present trend, Pakistan could soon become one of the food deficit countries in the near future. Therefore, there is a dire need to build storages for augmenting agriculture production.

Tarbela, Mangla and Chashma reservoirs have already lost about 5.3 MAF due to sedimentation. It is estimated that by year 2016, this loss would increase to 6.6 MAF, almost equal to the original combined capacity of Mangla and Chashma reservoirs. Due to complete stoppage of any sizable multi-purpose storage development after commissioning of Tarbela Dam in 1976, sustainability of existing irrigated agriculture of Pakistan is in serious jeopardy.

The present demand of electricity in country is above 17,000 MW, which is estimated to cross 30,000 MW by the year 2017. A large-scale injection of power thus becomes inevitable. Hydropower will provide the required electricity at affordable price. Contribution of 4500 MW power from Diamer Basha Dam will go a long way in alleviating this situation.

#### **Main Features**

Main Dam

Maximum Height 272 m

Type Roller Compacted Concrete (RCC)

Diversion System
2 No. Diversion tunnels

1 No. Diversion channel

Upstream and Downstream Cofferdams

> Reservoir Level 1160 m

Gross capacity 8.1 MAF (10.0 BCM) Live capacity 6.4 MAF (7.9 BCM)

Min. operation level EI.1060 m

Power House(s)

Total installed capacity 4500 MW

Location and type Two, one each under the right and left abutment

No. of units 12 each of 375 MW Average generation 19000 Gwh/year

PC-I approved cost
Rs.894,257 million (US\$ 11.17 Billion)

> E.I.R.R. (Base Case) 15.3%

Benefit / Cost Ratio
1.43

(Discount Rate 12%)

> F.I.R.R. **8.04**%

#### **PROJECT BENEFITS**

- Availability of about 6.4 MAF annual surface water storage for supplementing irrigation supplies during low flow periods
- Harnessing of renewable source of clean and cheap energy through installed capacity of 4500 MW
- Average Annual Generation 19000 GWh
- Extend Life of Tarbela reservoir by blocking the sediments
- Additional Annual Generation at Tarbela 1111GWh
- Reduction of dependence on thermal power, thus saving foreign exchange
- Employment opportunity, particularly to the locals, during the construction and operation
- Creation of massive infrastructure leading to overall socio-economic uplift of the area and standard of living of people
- The Project will pay back its cost in 8 years
- Annual Earning of Rs.232.8 Billion.

#### **FINANCIAL BENEFITS**

- Financial Benefits of electricity produced US\$ 1.9 Billion (19 Billion units x 10 cents)
- Financial Benefits of water stored US\$ 0.660 Billion
- Savings in Foreign Exchange of Equivalent electricity on imported oil US\$ 2.85 Billion
- Carbon Credit Benefits US\$ 0.300 Billion

#### **ENVIRONMENT AND CULTURAL HERITAGE IMPACT ASSESSMENT**

No. of villages affected
No. of houses affected
Population affected
Agricultural land submerged
Area to be affected
Length of KKH submerged
Pre-historic rock carvings
31
3037
28,650
2660 acres
37419 acres
100 km
33000

#### RESETTLEMENTACTION PLAN

The Income level in the project areas is extremely low. The Resettlement Action Plan envisages poverty alleviation. The compensation to be paid for involuntary resettlement would include prescribed possible entitlement as applicable in legislation. Affectees would be resettled in 9 model villages in the close vicinity, with better living condition. Their means of livelihood would be ensured. Affectees would be provided 5 Marla plots free of cost in developed model villages with all civic amenities and also 6 Kanal agricultural land for cultivation on payment. The total cost of PC-I (Part-I) Land Acquisition & Resettlement is estimated Rs.60 billion. Estimated Resettlement plan cost is Rs.12.245 billion. In order to resolve the issue of Resettlement/Land Acquisition, Prime Minister of Pakistan constituted Ministerial Committee, wherein Chief Minister Gilgit Baltistan was an observer and this committee unanimously approved Rs. 40 billion as Land Acquisition charges, agreed by all the stake holders. Council of Common Interests (CCI) under the chairmanship of Prime Minister has approved this project in its meeting held on July 18, 2010.

#### **ENVIRONMENTAL MANAGEMENT PLAN**

Environment Management Plan has been prepared. The Plan provides the possible environment impacts measures for the mitigation and monitoring. The estimated cost for the Environmental Management Plan is about 853.96 million.

#### **GEOLOGY, LAND AND SOILS**

- Reservoir Impounding
- Construction of dams and appurtenant Structures
- Temporary camps
- Dumping of soil or waste

#### **CLIMATE AND AIR**

Change of local climate through Air pollution

#### WATER

- Over use of nullahs for water supply
- Over exploitation of springs
- Pollution of surface water
- o Contamination of Indus water due to mixing of sewage. Sewage treatment plants

#### FLORA AND FAUNA

- Loss/degradation of natural plants
- o Threats to wildlife

#### FORESTATION AND FISH STOCK

Due to the construction of the Project over 50,000 trees would be lost. The trees are to be planted on 1:3 ratio for preservation and improvement of ecosystem. The cost of compensation for the lost trees and planting the new trees and is estimated at about US\$ 7 million.

- Anticipated damage to fish stocks due to discharge of effluent in river water
- o Two fish hatcheries shall be built for fish culture

#### ROCK CARVINGS

- o Protection of damage to rock carvings at the dam site and in the guarry areas.
- o Physical relocation of most important rock carving objects, where feasible;
- Documentation of all important rock carving objects;
- o Production of replicas of carvings for exhibition;
- o Establishment of Gilgit-Baltistan Rock Carvings Exhibition Centre.
- Special Project to preserve Rock Carving under the guidance of Dr. Harald Hauptmann in association with Rogers Kolachi Khan & Associates (The Cultural Heritage & Development Consultants)

#### **Project Implementation**

Implementation of the dam appurtenant structures shall be through international competitive bidding comprising of the following five lots:-

Rs. in Million Const. Period Sr. Total No. **Description of work** Local Foreign Cost (Yrs.) Contract Lot-1 87680 58480 146160 9 1. (Concrete Dam and Related Structures including Diversion Tunnels and Permanent Access Bridge) 40960 2. Contract Lot-2 13840 54800 6.4 (Underground Works and Related Structures (Left and Right Banks) Contract Lot-3 3. 3360 30400 33760 8 (Hydro-Mechanical Equipment and Hydraulic Steel Structures) 4. Contract Lot-4 8240 74160 82400 7 (Power Plant Generation Equipment (Left and Right Bank) Contract Lot-5 5. 8720 76320 85040 7 (Electrical High Voltage Equipment and Power Plant Electrical Equipment (Left and Right Bank).

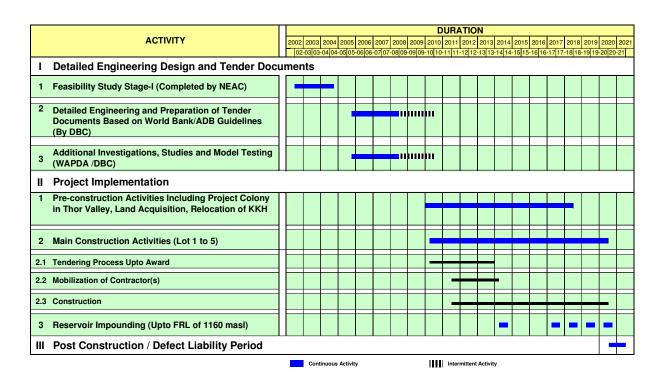
#### Year wise phasing of Project Cost

	Financia	Financial Phasing (US \$ in Million)				
Period	Total	Total LCC				
I. Pre Construction		_				
2009-10	317.30	317.00	-			
2010-11	460.47	341.74	118.73			
Sub Total-I	777.77	659.04	118.73			
II. Construction						
2011-12	380.18	299.03	81.15			
2012-13	689.40	511.11	178.29			
2013-14	1056.89	542.75	514.14			
2014-15	1211.23	676.84	534.39			
2015-16	1463.71	808.26	655.45			
2016-17	1603.29	935.90	667.39			
2017-18	1398.67	933.54	465.13			
2018-19	1104.50	828.44	276.06			
2019-20	1088.06	879.61	208.45			
Sub Total-II	9995.93	6415.48	3580.45			
III. Post Construction						
2020-21	404.54	191.91	212.63			
IV. Total (I+II+III)	11178.24	7266.43	3911.81			

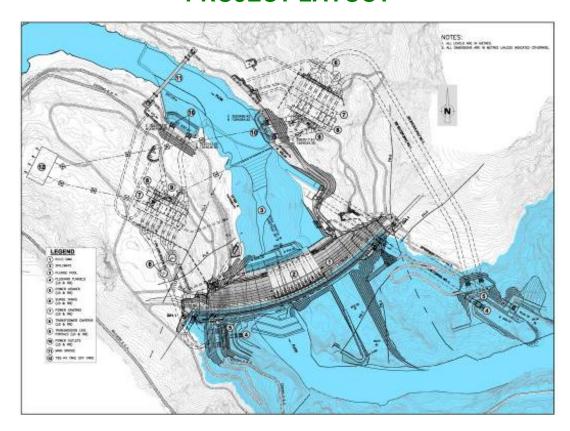
#### **Present Status**

- Detailed Engineering Design of Diamer Basha Dam Project (DBDP) was completed in June-2008.
- PC-I for Land Acquisition and Resettlement was approved by Executive Committee of National Economic Council (ECNEC) on 6.11.2008 for Rs. 60 billion.
- Main PC-I for DBDP was approved by ECNEC on 20.08.2009 for Rs.894.257 billion.
- Resolution on Consensus of Diamer Basha Dam Project approved from Council of Common Interest (CCI) on 18.07.2010.
- Rs. 92 million were released to DCO Kohistan Khyber Pakhtunkhwa for acquisition of land for contractor's camp.
- In June 2010, Rs. 1000 million has been released by Govt. of Pakistan to WAPDA for acquisition of land in Gilgit-Baltistan and released to the Land Acquisition Collector.
- Rs. 15 billion has been allocated in PSDP 2010-11. Rs. 2 billion released by Govt. of Pakistan to Gilgit Baltistan for Land acquisition.
- Pre-qualification of contractors and selection of project consultants shall be started soon.
- Contract awarded for construction of Project Offices and Staff Colonies.

#### TENTATIVE TIMEFRAME FOR OVERALL IMPLEMENTATION



#### PROJECT LAYOUT



### TRANSMISSION SCHEME FOR DISPERSAL OF POWER FROM DIAMER BASHA DAM PROJECT

Diamer Basha Dam Hydro Power Project (HPP) has a generation capacity of 4500 MW and it is expected to be commissioned by year 2018-19. The location of Diamer Basha HPP is on Indus River, 315 km upstream of Tarbela Dam. The 765 kV HVAC Transmission Scheme for Dispersal of Power from Diamer Basha HPP to the major load centers in the National Grid is envisaged as under:

- 765 kV Transmission Lines from Basha HPP to a newly proposed 765 kV Substation at Gujar Khan (3x407 km)
- 765 kV Transmission Lines from Gujar Khan to a newly proposed 765 kV Substation at Lahore (2x260 km)
- In & Out of 500 kV Rewat Gujranwala Transmission Line at Gujar Khan
- A new 765 kV Substation at Gujar Khan
- A new 765 kV Substation at Lahore

The contract for feasibility study for evacuation of power from Northern Areas has been awarded to JV comprising of P.B. (UK), Teshmont (Canada) and Mirza Associate Pakistan on 26.06.2009.

#### TARBELA 4TH EXTENSION PROJECT

**LOCATION** 

Tarbela Dam

**Existing Installed Capacity** 

3478 MW

#### **SALIENT FEATURES**

#### Tunnel-4

- Purpose
- Type
- Diameter
- Length

#### Dam

- Height
- Length

#### **Spillway**

- 4<sup>th</sup> Extension estimated Installed Capacity
- Estimated Project Cost



(Already constructed)

Irrigation

Concrete/Steel Lined

45 ft to 36 ft

2997 ft

(Already constructed)

485 ft (147.82 m)

9000 ft (27434 m)

(Already constructed)

1350 MW

US\$ 908 Million

#### **PRESENT STATUS**

- ➤ The revised PC-II of the subject project stands approved by Central Development Working Party (CDWP) on 08.06.2010.
- Contract Agreement duly approved by World Bank signed on 10<sup>th</sup> June 2010 with JV of Mott MacDonald UK and Coyne et Billier France now called as the "Tarbela 4 Consultants JV".
- > Design work on various component of the project in progress.
- > Geological Survey, Drilling & Investigation Works in progress at site.
- ➤ Contract signed with the member of Panel of Experts and International Review Consultants.
- Feasibility Report submitted by the Consultants and circulated to all POE members on 24.12.2010.
- ➤ Consultants/World Bank Experts have explored the possibility to generate 1350 MW with two turbines.
- ➤ Completion of the Consultancy Services expected by September, 2011.

## TRANSMISSION SCHEME FOR DISPERSAL OF POWER FROM TARBELA $4^{\text{TH}}$ EXTENSION HYDROPOWER PROJECT

Tarbela 4<sup>th</sup> Extension Hydropower Project has a generation capacity of 1350 MW and it is expected to be commissioned in six years. The location of Tarbela 4<sup>th</sup> Extension Hydropower Project is on Indus River present Tarbela Dam's already constructed 4<sup>th</sup> tunnel. The 500 kV Transmission Scheme for Dispersal of Power from Tarbela 4<sup>th</sup> Extension Hydropower Project to Faisalabad the major load centers in the National Grid is envisaged as under:

• 500 kV Transmission Lines from Tarbela 4<sup>th</sup> Extension Hydropower Project to Faisalabad.

The estimated cost of the above Power Dispersal Scheme for Tarbela 4<sup>th</sup> Extension Hydropower Project is about US\$ 150 million.

#### KOHALA HYDROPOWER PROJECT

#### **LOCATION**

The project is located in Muzaffarabad District, Azad Jammu & Kashmir. The dam site is proposed just upstream of Domel on Jhelum River, 30 km and 174 km from Muzaffarabad and Islamabad, respectively and powerhouse is located 7 km upstream from Kohala Bridge.

#### **SALIENT FEATURES**

**Installed Capacity** 1100 MW Gross Head 320 m 425 m<sup>3</sup>/sec Design Discharge 4800 Gwh Mean Annual Energy No. & Type of Turbines 4 (Francis) Type of Dam **RCC** Height of Dam 57 m Head race Tunnel length 17760 m

Total Base Cost US\$ 2155 Million

EIRR 19.9%
Benefit Cost Ratio 1.83
Estimated construction period 6 Years

#### **PRESENT STATUS**

- Final feasibility study of the project has been completed in December, 2008 and Detailed Engineering Design and Tender Documents in November 2009.
- Private Power Infrastructure Board (PPIB) has issued LOI to China International Water and Electric Power Company (CWE) on 15.01.2009.
- The project is now being dealt by PPIB

Transmission Scheme for Dispersal of Power from Kohala Hydropower Project to Gujranwala – Estimated Cost of US\$ 130 million.

#### MUNDA DAM MULTIPURPOSE PROJECT

#### **LOCATION**

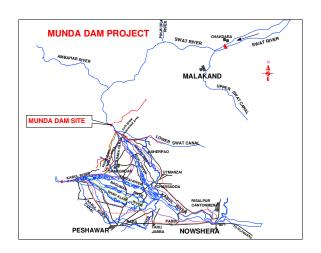
This project is proposed to be constructed on Swat River about 5 Km upstream of Munda Head Works in Mohmand Agency (FATA), Khyber Pakhtunkhwa.

#### **OBJECTIVES**

i. Power Generation

ii. Flood Control

iii. Irrigation



#### **SALIENT FEATURES**

Type of Dam Concrete Faced Rock fill Dam

Height of Dam 698.820 Ft.
Gross Storage 1.290 MAF
Live Storage 0.676 MAF
Dead Storage 0.314 MAF

Flood Storage 0.081 MAF

Power Houses Installed Capacity 740 MW (Annual Energy 2407 GWh)

Command Area 16940 Acres
Left Bank Culturable Command Area 10057 Acres

Project Cost Rs 119 Billion (US\$ 1401 Million)

EIRR 13.2%
Construction Period 7 Years

#### **PRESENT STATUS**

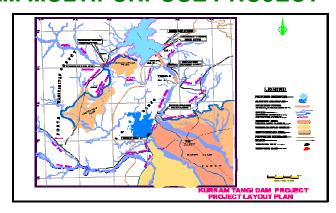
- Feasibility completed in March 2000.
- Revised PC-II for Detailed Engineering Design and Tender Documents amounting to Rs.652.000 million approved by CDWP in its meeting held on October 11, 2008.
- Expression of Interest (EOI) for short listing of Consultants for Detailed Engineering
  Design and Preparation of Tender Documents received from Nine (09) local and
  foreign consulting firms, out of them five JVs are short listed.
- Request for Proposal (RFP) issued to invite Technical and Financial Proposals from short listed Consultants on May 16, 2011.

Transmission Scheme for Dispersal of Power from Munda Dam Project to Peshawar – Estimated Cost of US\$ 22 million.

#### **KURRAM TANGI DAM MULTIPURPOSE PROJECT**

#### Location

The proposed project site is located across Kurram river in North Wazirstan Agency about 22 KM up-stream of Kurram Garhi Head works and 32 KM North of Bannu City in Khyber Pakhtunkhwa.



#### **Salient Features**

**Project Benefits** 

**PC-II Cost** 

• Dam Height 322 ft

Gross Storage
1.20 MAF-1.48 BCM
Live Storage
0.90 MAF-1.11 BCM
Power Houses (5 Nos)
83.4 MW (350 GWh)

• Command Area 3,62,380 ACRES (including new area of 84,380 Acres)

Supplementing existing System of 277,500 Acres

Civil & Marwat Canals

Irrigated Agriculture Development

• Hydropower generation

• Socio-economic uplift of the area.

• Employment opportunities during the construction and maintenance of the Project.

Development of Fisheries.

Rs.125.60 Million

**Approving Authority** Approved by ECNEC on 25.02. 2005

PC-I Cost Rs. 59 Billion

(Equivalent to **US\$ 700 Million**)

Consultants M/s Pakistan Engineering Services (PES) JV appointed as

Consultants for the preparation of feasibility and Detailed

Engineering Design of the project.

#### **Present Status**

- Feasibility study, Detailed Engineering Design and Tender Documents completed in March, 2005 and redesigned for elevated height in 2007.
- Project Director appointed for construction of the Project.
- M/s MMP-PES JV has been approved as Consultant for supervision of construction work.
- Expression of Interest (EOI) pre-qualification of Contractors received on February 28, 2011 and under evaluation.

#### **BUNJI HYDROPOWER PROJECT**

#### **LOCATION**

The project is located on Indus River near Gilgit.

Power House and Dam sites are 560 km &
610 km, respectively from Islamabad.

#### **SALIENT FEATURES**

Installed Capacity 7100 MW

Gross Head 445 m

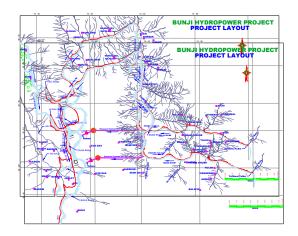
Design Discharge 1900 m³/sec

Mean Annual Energy 24088 GWh
No. & Type of Turbine 20 (Francis)
Type of Dam Gravity RCC

Height of Dam 190 m

Headrace Tunnels 5 No (7.8 km long)
Estimated Project Cost US\$ 6.8 Billion

Estimated construction period 9 Years



#### **PRESENT STATUS**

- Hydro Planning Organization in association with short term consultants finalized the Pre-Feasibility report in March 2005.
- Draft Feasibility Report was submitted by the Consultants on March 31, 2009.
- Draft detailed design report and Draft tender documents of different lots have been submitted by the Consultants, which are under review by different quarters. In the mean time field investigation are going on till the finalization of detailed design.
- Chairman ECNEC has accorded anticipatory approval to incur an expenditure of Rs.859.908 million on Bunji Hydropower Project upto 30.06.2011.

Transmission Scheme for Dispersal of Power from Bunji Hydropower Project to Major Load Centres in the National Grid – Estimated Cost of US\$ 1.6 billion.

#### **KEYAL KHWAR HYDROPOWER PROJECT**

#### **LOCATION**

The project is located in the Khyber Pakhtunkhwa Province of Pakistan on Keyal Khwar in Kohistan District. The project is accessible by road and is at a distance of 310 km from Islamabad. Keyal

Khwar is the right bank tributary of Indus River.

#### SALIENT FEATURES

Installed Capacity

Gross Head

Design Discharge

Mean Annual Energy

No. & Type of Turbine

122 MW

732 m

22 m³/sec

426 GWh

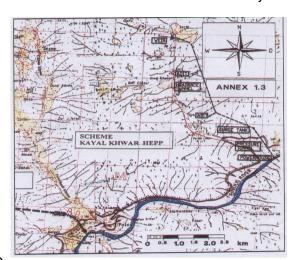
2, Pelton

Type of Dam Concrete gravity

Height of Dam 42.5

Estimated Project Cost 180 million EURO

EIRR 15.50%



- Feasibility Report completed in October, 2007.
- Loan Project Agreement Euro 79 Million between GOP and KfW of Germany signed on November 11, 2008 for implementation of the Project. Supplementary Loan Agreement Euro 20 Million signed on 11-04-2009.
- M/s Lahmeyer Germany as Lead Firm in association with M/s NDC and EASE PAK (JV) engaged as consultants.
- Inception report received on 4.10.2010 and circulated to WAPDA formations for comments.

#### **GOLEN GOL HYDROPOWER PROJECT**

#### **LOCATION**

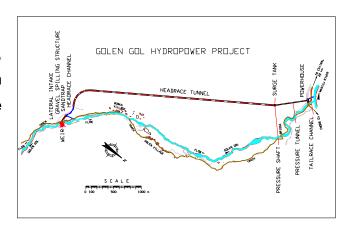
The project is located on Golen Gol Nullah, a tributary of Mastuj River, 25 Km from Chitral Town in Khyber Pakhtunkhwa. The project is about 550 km from Islamabad.

#### **SALIENT FEATURES**

Installed Capacity (MW)	106
Gross Head	435
Design Discharge (m³/sec)	30
Mean Annual Energy (GWh)	436
No. & type of Turbine	3, Peltor

US\$)

Implementation Period (Months) 48



#### **PRESENT STATUS**

Estimated Project Cost (Mill.

Feasibility Study completed by HEPO/GTZ in 1997 is updated in 2005.

130

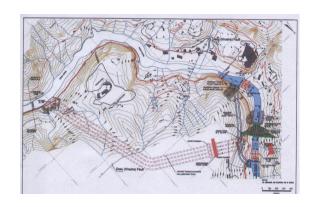
- Study for Detailed Design and preparation of Tender Documents completed by a joint venture of PES, FICHTNER, Engineering Associates.
- Construction of O&M WAPDA Staff Colony is in progress and will be completed in 2011.
- Lot-2 & Lot-3.1 Civil Works & Power house, the contract has been awarded to M/s SAMBU, agreement signed and the contractor is being mobilized.
- Pre-qualification of contractor for Lot-3.2 E&M Works has been finalized and tender documents issued to the contractor and last date of submission is extended upto 31.03.2011.
- Pre-qualification documents of firms for Lot-4 Transmission Line have been vetted by the Donors and Tender will be floated shortly.
- M/s Mott McDonald has been appointed consultants for construction supervision.
- Cost of Works has been agreed by the following donors:

-	Saudi Development Fund for Civil Works	(US\$ 40 Million)
-	Kuwait Development Fund for E&M Works	(US\$ 37 Million)
-	OPEC for Transmission Lines	(US\$ 30 Million)

#### DASU HYDROPOWER PROJECT

#### LOCATION

Dasu hydropower project is a run of river scheme 7 km upstream of Dasu village on Indus River, 74 km downstream of Diamer Basha Dam and 345 km from Islamabad.



#### **SALIENT FEATURES**

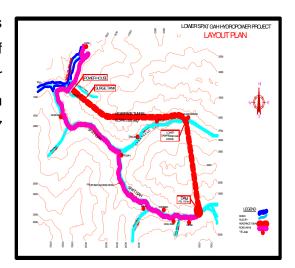
1	River	Indus
2	Capacity (MW)	4320
3	Annual Energy (GWh)	21300
4	Gross Head (m)	210
5	Design Discharge (m <sup>3</sup> /s)	2600
6	Dam Height (m)	233 above bed rock
7	Type of Dam	Roller Compacted Concrete
8	Gross Storage Capacity (MAF)	1.15
9	Power Tunnel (Km)	3.1 (average)
10	Powerhouse Type	Underground
11	Type of Turbines	Vertical Francis
12	No. of Units	8
13	Dam Crest Level	957
14	Normal Reservoir Level (m)	950
15	Spillway Crest (m)	930
16	Tail Water Level (m)	738
17	Total Base Cost (Million US\$)	5206
18	Detailed Design study period	18-months
19	Estimated Construction period (years)	8

- The Feasibility Study of the Project completed on 28th February, 2009 by a Joint Venture of M/s NESPAK (Lead Firm), ACE, MWH and COLENCO in association with Binnie & Partners.
- World Bank offered financing for Detailed Engineering Design and Tender Documents and Project Construction if project would be developed in stages. WAPDA accepted the proposal of World Bank on 15.04.2010.
- The World Bank Mission asked WAPDA to consider the possibility of staged/phased construction of the project.
- The funding US\$ 4.5 million from WCAP for Detailed Engineering Design and Preparation of Tender Documents was approved by Steering Committee on WCAP in its meeting held on 13.04.2010.
- Prequalification of Firms/JVs has been completed.
- Technical and Financial Proposals submitted by the three Pre-qualified JVs are under evaluation.

#### LOWER SPAT GAH HYDROPOWER PROJECT

#### **LOCATION**

Spat Gah is the left bank tributary of Indus River with its confluence 8 km downstream of Dasu town in Kohistan District, Khyber Pakhtunkhawa. The project layout has been planned on the right bank with powerhouse 7 from Dasu and 345 km from Islamabad.



km

#### **SALIENT FEATURES**

496 MW **Installed Capacity** Gross Height 745 m 81 m<sup>3</sup>/sec Design Discharge 2106 GWh Mean Annual Energy No. & Type of Turbine 3, Pelton Type or Dam **CFRD** Height of Dam 57 m Headrace Tunnel 12.5 km Pressure Shaft 1143 m Construction Period 5 Year

Estimated Project Cost US\$ 697 Million

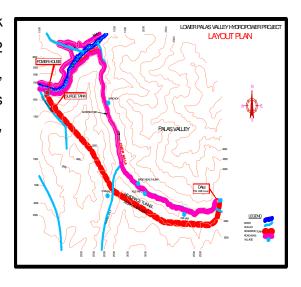
EIRR 18.4% FIRR 13.5%

- The feasibility report has been prepared by a Joint Venture: ILF (Germany), Poyry (Austria) and ACE (Pakistan) and report has been finalized in June 2010.
- WAPDA Authority in its meeting on 31.08.2010 has decided to implement Lower Palas Hydropower Project in Public private Partnership (PPP) mode. Govt. of Khyber Pakhtunkhwa has authorized WAPDA to develop the project on PPP mode.

#### LOWER PALAS VALLEY HYDROPOWER PROJECT

#### **LOCATION**

Palas valley (Chor nullah) is the left bank tributary of Indus River with its confluence 12 km upstream of Patan in Kohistan District, Khyber Pakhtunkhawa. The project layout has been planned on the left bank with powerhouse, 2 km from Patan and 310 km from Islamabad.



#### **SALIENT FEATURES**

665 MW **Installed Capacity** Gross Head 805 m 101 m<sup>3</sup>/sec Design Discharge 2635 GWh Mean Annual Energy No. & Type of Turbine 3, Pelton Type or Dam **CFRD** Height of Dam 55 m Headrace Tunnel 18.5 km Pressure Shaft 1200 m Construction Period 5 Year

Estimated Project Cost US\$ 763 Million

EIRR 20.8% FIRR 15.6%

- The feasibility report has been prepared by a Joint Venture: ILF (Germany), Poyry (Austria) and ACE (Pakistan) and report has been finalized in June 2010.
- The detailed engineering design and tender documents would take 24 months.
- WAPDA Authority in its meeting on 31.08.2010 has decided to implement Lower Palas Hydropower Project in Public private Partnership (PPP) mode. Govt. of Khyber Pakhtunkhwa has authorized WAPDA to develop the project on PPP mode.

#### **AKHORI DAM PROJECT**

#### **LOCATION**

Akhori Dam site is located near Akhori Village across Nandna Kas, a small tributary of Haro River in Attock District of Punjab, Akhori Reservoir is an off-channel storage, which will draw water from Siran Pocket of Tarbela Reservoir through conveyance channel.

#### **OBJECTIVES**

- (i) Storage of water for:
  - Supplementing Indus Basin Irrigation System and
  - Power Generation

#### **SALIENT FEATURES**

#### **Main Dam**

Dam Type	Earth & Rock fill
Height	400 feet
Gross Storage	7.6 MAF
Live Storage	6.00 MAF

#### Saddle Dam

Height 213 feet Length 4.78 Miles

#### **Conveyance Channel**

Conveyance Channel Length
Conveyance Channel Capacity
Bed Width
Depth

23 Miles (37 Km)
60,000 Cusecs
249.3ft (76 m)
32.8ft (10 m)

#### **Installed Capacity**

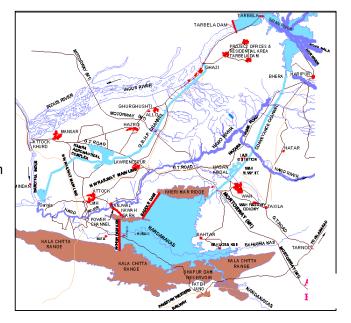
Hydel Power Potential 600 MW (2155 GWh/Annum)

#### **Environmental and Resettlement**

No of Affectees 55800No of Houses 9270

Land Submergence
 Estimated Cost
 Construction Period
 65976 Acres
 US\$ 4.4 Billion
 5 Years

- Feasibility Study Report completed on Jan. 26, 2006.
- PC-II for Detailed Engineering Design and Tender Documents of the Project amounting to Rs. 818.00 Million submitted on June 23, 2006 for approval of ECNEC which is awaited.
- PC-I for land acquisition and resettlement of affectees under approval of ECNEC.
- Pre-qualification of consultants for detailed engineering design completed.
- RFP for inviting financial and technical proposals of Consultants for detailed engineering design in progress.



#### THAKOT HYDROPOWER PROJECT

#### **LOCATION**

Thakot dam site is located in a narrow section of Indus River, about 3 km downstream of Besham. Distance from Islamabad is about 240 km.

#### **SALIENT FEATURES**

Installed Capacity 2800 MW

Gross Head 138 m

Design Discharge 2900 m<sup>3</sup>/sec

No. & Type of Turbines 8, Francis

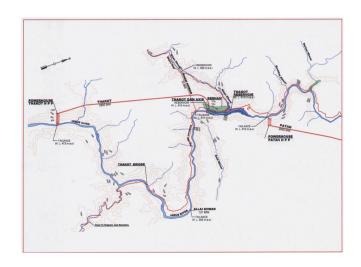
Mean Annual Energy 14095 Gwh

Height of Dam 60 m

Tunnel Length 19.8 km

Estimated Project Cost US\$ 6 Billion

Study period 24 months



- Identified by MONENCO in "Inventory and Ranking Study" in November 1984 and reviewed by Hydro Planning Organization(HPO), WAPDA
- PC-II preparation of Feasibility Study has been approved by the Planning Commission.

#### PATAN HYDROPOWER PROJECT

#### **LOCATION**

Patan dam site is located on the Indus River about 4 km upstream of village Patan downstream of Keyal Khwar. The power house (underground) is situated on the left bank 8 km upstream of Besham and 275 km from Islamabad.

# PATAN TOWN PATAN HPP PATAN HPP PATAN HAPP PATAN HA

#### SALIENT FEATURES

Installed Capacity 2800 MW

Gross Head 150 m

Design Discharge 2600 m<sup>3</sup>/sec

No. & Type of Turbines 8, Francis

Mean Annual Energy 15230 Gwh

Height of Dam 104 m
Tunnel Length 18.0 km

Estimated Project Cost US\$ 6 Billion

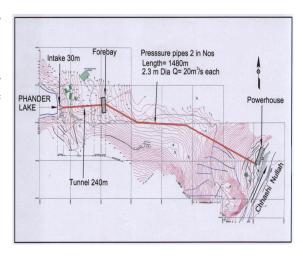
Study period 24 month

- Identified by MONENCO in "Inventory and Ranking Study" in November 1984 and reviewed by Hydro Planning Organization, WAPDA.
- Capacity reviewed and updated by HPO.
- PC-II for Feasibility Study has been approved by CDWP on 17.09.2009.
- Preparation of RFP documents have been prepared.

#### PHANDAR HYDROPOWER PROJECT

#### **LOCATION**

The project area is located between Phandar Lake and Chhashi Gol, near the Chhashi village on the right side of Ghizar River in Ghizar District of Northern Areas. Phandar Lake is located about 160 km north-west of Gilgit town and 772 km north of Islamabad.



#### **SALIENT FEATURES**

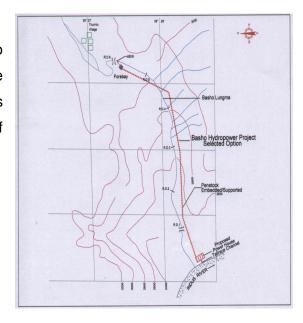
**Installed Capacity** 80 MW **Gross Head** 237 m Design Discharge 40 m<sup>3</sup>/sec Mean Annual Energy 350 GWh No. & Types of Turbine Pelton **Estimated Project Cost** US \$ 70 Mill Study Period (months) 18 Months Implementation Construction Period 48 Months

- Feasibility was completed by HPO, WAPDA with GTZ of Germany under Technical Assistance Program in 2003.
- Consultancy Contract Agreement has been signed between WAPDA & PHC on 22.10.2010.
- Consultancy Contract Agreement by WAPDA and Phandar Hydro Consultants (PHC) has been signed on 22.10.2010.
- Consultants for Detailed Engineering Design and preparation of tender documents have been mobilized on 1<sup>st</sup> November 2010.
- Inception report has been submitted to WAPDA on 9<sup>th</sup> February 2011.
- The report has been circulated to different WAPDA formations for comments.
- M/s Afd has been requested for a soft loan of US\$ 75Mill for implementation/construction of project. The cost includes environmental mitigation and transmission line.
- Preparation of Detailed Engineering Design and Tender Documents is in progress and will be completed in May 2012.

#### **BASHO HYDROPOWER PROJECT**

#### **LOCATION**

The proposed scheme is identified along the Basho Nala (Lungma), a left tributary of Indus River. The confluence of Basho Nala with Indus River is located about 40 km downstream of north-west of Skardu town and 704 km north-east of Islamabad.



#### **SALIENT FEATURES**

Installed Capacity 28 MW

Gross Head 949 m

Design Discharge 3.5 m<sup>3</sup>/sec

-Mean Annual Energy 135 GWh

No. & Type of Turbine 3, Pelton

Type of Weir Tyrolean Weir

Length of Penstock 4478 m

Estimated Project Cost US\$ 45 Million

Study Period for updation/review

of Feasibility Study

7 Months

Implementation Construction Period 48 Months

- Feasibility report was completed by HEPO (WAPDA) with technical collaboration of GTZ of Germany.
- M/s. Afd have informed that Afd headquarter has accepted the request to finance the updation of feasibility study from grant. Selection of Consultants will be started soon.
- The study period is 6 Months only. Phase-II is consisting of Detailed Engineering Design study and implementation of the project.

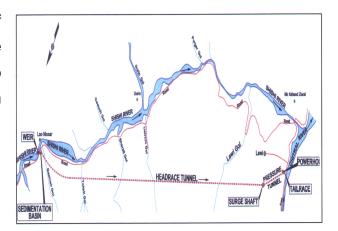
## LAWI HYDROPOWER PROJECT

#### **LOCATION**

The project area is located on the right bank of Shishi River, a left tributary of Chitral River. The project involves diversion of Shishi River into Chitral River. The Project is about 350 km from Islamabad.

### **SALIENT FEATURES**

Installed Capacity (MW) 70 MW Gross Head (m) 413 m 20 m<sup>3</sup>/sec Design Discharge Mean Annual Energy 303 Mil. KWh No. & Type of Turbine 3 (Pelton) **Project Base Cost US\$ 120 Mill EIRR** 18.51% Implementation Period 4 Years




- The Feasibility Study of Lawi HPP was completed in April 2009.
- A presentation was made to Governor KPK and Chief Minister KPK on projects being handled by WAPDA in the Province of KPK. Development of Lawi on PPP mode was discussed in Length.
- Government of KPK decided to take-up Lawi HPP from own resources and asked WAPDA to provide feasibility study free of cost.
- Now WAPDA Authority has handed over the Feasibility Report to Govt. of KPK without any cost on dated 08.12.2010. Govt. of KPK will decide the commencement date of Lawi HPP.

## HARPO HYDROPOWER PROJECT

#### **LOCATION**

The proposed scheme is identified along 2.5 km lower stretch of Harpo Nala (Lungma), a left tributary of Indus River in Rondu Area, district Skardu. The project area is located 75 km northwest of Skardu town and 670 km north-east of Islamabad.



#### **SALIENT FEATURES**

Installed Capacity

Gross Head

716 m

Design Discharge

5.5 m³/sec

Energy Generated

187 GWh

Penstock Length

No. of Units

3 Pelton

Project Cost (including T. Line) US\$ 46 Million

Study Period for updation/ review of

Feasibility Study

Implementation Construction Period 48 Months

#### **PRESENT STATUS**

• Feasibility report was completed by Hydro Planning Organization (WAPDA) with the technical collaboration of GTZ of Germany in February 2002.

7 Months

- WAPDA Authority in its meeting held on June 22, 2010 has approved to award the contract to M/s. NDC (Lead Firm).
- Financing Agreement among Kfw, EAD (GoP) & WAPDA has been signed on 6<sup>th</sup> September, 2010 for grant of 675000 Euro's.
- Consultancy Contract Agreement for Updation/ Review of Feasibility Study has been signed between WAPDA and Harpo Hydropower Consultants (JV) on 20.12.2010.
- Advance Payment Invoice for mobilization of Consultants has been paid.

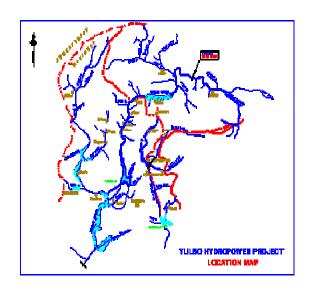
## YULBO HYDROPOWER PROJECT

#### **LOCATION**

The dam site is to be located on Indus River 6 km upstream of Silbo and Yulbo villages and the powerhouse is some 9 km upstream of village Shengus in Skardu District (Tehsil Dambudas).

#### **LAYOUT**

The dam axis is located some 1 Km downstream of the Astak Nala 92 Km downstream of Skardu Town. The river is about 80 m wise at this site. The headrace tunnels would be about 12 km on the right bank of Indus river. The powerhouse would be underground approximately 7 km downstream of Chutran village.



#### **SALIENT FEATURES**

2800 MW Generation Capacity 114,200 Km<sup>2</sup> Drainage Area  $990 \text{ m}^3/\text{s}$ Average Flow Dam Height 140 m Head Water Level 1920 m Tail Water Level 1796 m Length of Power Tunnel 12.1 km **Gross Head** 238 m Net Head 211 m  $1500 \text{ m}^3/\text{s}$ Design Discharge **Annual Energy** 11400 GWh

#### **PRESENT STATUS**

Plant Factor

- Desk Study and field reconnaissance initiated.
- The project is identified by MECO under CIDA grant during 1984 for a capacity of 710 MW.

45.8%

The capacity has been upgraded 2800 MW by HPO, WAPDA.

# SHYOK (YUGO) HYDROPOWER PROJECT

## **LOCATION**

The dam site is to be located on Shyok River near Yugo village, 60 km from Skardu city. The powerhouse site is located just downstream of Dam.

#### **SALIENT FEATURES**

•	Generation Capacity	520 MW
•	Average Flow	$365 \text{ m}^3/\text{s}$
•	Dam Height	165 m
•	Head Water Level	2590 m
•	Tail Water Level	2440 m
•	Length of Power Tunnel	1.0 km
•	Gross Head	150 m
•	Net Head	146 m
•	Design Discharge	$500 \text{ m}^3/\text{s}$
•	Mean Annual Energy	2080 GWh
•	Plant Factor	45.6%

- The project is identified by MECO under CIDA grant during 1984.
- The capacity has been studied by HPO, WAPDA.

## **TUNGUS HYDROPOWER PROJECT**

#### **LOCATION**

The dam site is to be located on Indus River 2 km upstream of Tangus village and 53 km downstream of Skardu city. The powerhouse site is located 6 km upstream of Dambudas and 65 km downstream of Skardu.

#### **LAYOUT**

The dam near Tangus village would divert Indus river flows on the left bank. The headrace would be about 11 km long and powerhouse would be underground near Skoyo village, 5 km downstream of Tormic nullah.

#### **SALIENT FEATURES**

•	Generation Capacity	2200 MW
•	Drainage Area	113,000 km <sup>2</sup>
•	Average Flow	$962 \text{ m}^3/\text{s}$
•	Dam Height	127 m
•	Head Water Level	2110 m
•	Tail Water Level	1920 m
•	Length of Power Tunnel	11.3 km
•	Gross Head	190 m
•	Net Head	170 m
•	Design Discharge	$1500 \text{ m}^3/\text{s}$
•	Mean Annual Energy	8800 GWh
•	Plant Factor	46.4%

- The project was identified by MECO under CIDA grant during 1984 for capacity of 685 MW.
- The capacity has been upgraded to 2200 MW by HPO, WAPDA.

## **SKARDU DAM PROEJCT**

#### **LOCATION**

Skardu Dam site is located on Indus river, 35 Km downstream of the Skardu city and 5 km downstream of Ayub Bridge.

#### **SALIENT FEATURES**

River Indus **Generation Capacity** 1600 MW Distance from mouth 2550 Km Dam height 230 m Head Water Level 2260 m Tail Water Level 2134 m Live Storage 7.50 MAF 5.0 MAF Dead Storage 951 m<sup>3</sup>/s Average Flow Mean Annual Energy 9300 Gwh

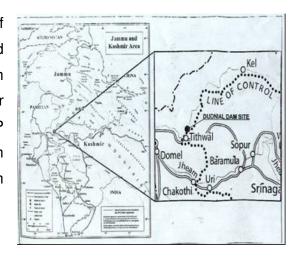
#### **PRESENT STATUS**

The Project is identified for storage during inventory and ranking study of major hydropower projects carried out by MECO under CIDA grant in 1984.

## **DUDHNIAL HYDROPOWER PROJECT**

#### **LOCATION**

The project is located on the right bank of Neelum river, 103 km north east of Muzaffarabad in AJK. Dam site is to be located 2 km upstream of Dudhnial village and Powerhouse near Dowarian village 63 km upstream of N.J. HPP Dam site. The project area is accessible from Muzaffarabad, through truckable road, 240 km from Islamabad.



#### **SALIENT FEATURES**

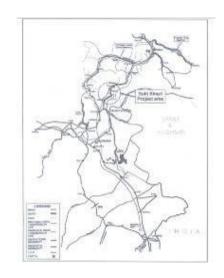
Installed Capacity (MW)	960
Net Head (m)	368
Design Discharge (m³/sec)	300
Mean Annual Energy (GWh)	5425
No. & Type of Turbine	4 francis
Height of Dam (m)	210
Headrace tunnel length (km)	9.3
Reservoir length (km)	38
Tentative Live Storage (MAF)	1.0

- The project was initially conceived in early 80's. Hydro Planning Organization studied the project to generate 960 MW in addition to live storage 1 MAF.
- PC-II Proforma for Pre-feasibility study has been submitted to the Ministry of Water & Power for approval.

## SUKI KINARI HYDROPOWER PROJECT

#### **LOCATION**

The Suki Kinari hydropower project is located in KHYBER PAKHTOONKHWA on Kunhar River with a dam 10 km upstream of Kaghan, a 21.4 km long headrace tunnel and an underground power station near Paras village.



#### SALIENT FEATURES

Installed Capacity

Estimated Annual Energy

Plant Factor

Type

Net Head

Tunnel length

Construction Period

Estimated Cost

Proposed Interconnection

840 MW (4 × 210 MW, Pelton Wheel)

2958.1 GWh

40.2%

Run-of-River 823.5 meters

21.4 km

6 years

US \$ 1138.93 million (2008 level)

500 kV line to Neelum Jhelum (85 km)

#### **BACKGROUND**

Letter of Interest (LOI) was issued by PPIB on 15-11-2005 under the 2002 Power Generation Policy to a private power company, M/s SK Hydro (Pvt.) Ltd. for the development of the project. The company hired Mott McDonald as consultant for conducting the feasibility study of the project. A Panel of Experts monitored the feasibility study as per the requirements of the 2002 Policy.

The Feasibility Study was completed in March 2008 and has been subsequently approved by the PPIB.

- The tariff approved by NEPRA on 18-11-2008
- The Generation License is under process in NEPRA
- LOS issuance is in process in PPIB

## TRAPPI HYDROPOWER PROJECT

#### **LOCATION**

The project area is located on the Sirran River near Trappi Village. The Project is 18 km from Mansehra in Khyber Pakhtoonkhwa Province and about 160 km from Islamabad.

### **SALIENT FEATURES**

Installed capacity 30 MW

Mean Annual Energy 212.7 GWh

Dam height 140 m
Dam Crest 450 m
Reservoir Maximum 2600 ft

Operating Level

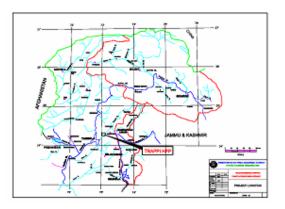
Live Storage 200,000 Acre-ft

Pressure pipe/tunnel 1500 m

Design discharge 25 m <sup>3</sup>/s

Maximum gross head 168 m

Plant factor 80.9%

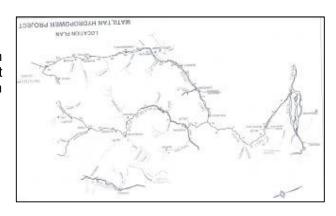


- Project identified by Hydro Planning Organization, WAPDA.
- PC-II for preparation of feasibility study is in process of approval from WAPDA.

## MATILTAN HYDROPOWER PROJECT

#### **LOCATION**

The Matiltan hydropower project is located on Ushu River (tributary of Swat River) with its project structures at a distance between 8 km and 15 km from Kalam.



#### **SALIENT FEATURES**

Installed CapacityFirm Capacity

Estimated Annual Energy

Plant Factor

Type

Gross Head

Tunnel length

Construction Period

Estimated Cost

Proposed Interconnection

84 MW (3 × 28 MW, Francis turbines)

19 MW 346 GWh

47%

Run-of-River

201 meters

6.5 km

4 years

US \$ 133 million (2002 level)

132 kV line to Madyan Grid Station (110 km)

#### **BACKGROUND**

Feasibility Study of the project was carried out under the supervision of SHYDO by Sir William Halcrow & Partners Ltd. UK in 1996. LOS for developing the project in the private sector was issued by the Government of KHYBER PAKHTOONKHWA on 17-07-1996 under the 1995 Hydel Policy. It was originally valid upto 16.01.98 and was extended from time to time and as per last extension, it was valid until December 31, 2002 and its validity has now expired. The original LOS was issued to M/s Sachal Engineering who later entered into partnership with M/s Synergic Hydro Asia and proposed to develop the project with their collaboration.

However, the project development could not be started mainly because the up-front tariff offered by GOP in the 1995 Hydel Policy was withdrawn in 1997 and subsequent tariff negotiations failed to reach a satisfactory conclusion.

- The foreign partners (M/s Synergic Energy) of the sponsors have withdrawn and it does not seem likely that they would be able to implement the project because of lack of expertise/resources. However, the sponsors have not withdrawn their right to develop the project.
- WAPDA was offered to implement the project with the collaboration of the Govt. of Khyber Pakhtoonkhwa. However, the Govt. of Khyber Pakhtoonkhwa will negotiate with the sponsors for an amicable solution for implementation of the project.

## MAHL HYDROPOWER PROEJCT

#### **LOCATION**

Mahl is a run of river hydropower project proposed on Jhelum River from 4 to 5 km upstream of Mahl River confluence with the Jhelum River upto tail water level of Kohala Hydropower Project. The access road to Dam and Powerhouse sites is available from Rawalpindi to Tain Dhel Kot through Lehtrar Road or from Rawalpindi to Murree to Kohala to Project Area along Jhelum River. The Project site is 100 km from Rawalpindi.

## The salient features of Mahl Project by WAPDA-GTZ are:

Project Location 34<sup>0</sup> 55' N, 73<sup>0</sup> 34, E

Normal reservoir level 557 masl
 Tail water level 504 masl
 Rated discharge 550 m³/s
 Gross head 53 m
 Net head 52 m

Rated capacity
 245 MW (Revised to 600 MW)

Dam height 75 m

Diversion tunnel
 2 No. 14.2 m dia and 950 m length

• Design flood 33,200 m<sup>3</sup>/s

- The proposed Mahl Hydropower Propjet was originally offered by Private Power Infrastructure Board (PPIB) in 2005 to China International Water and Electric Corporation (CWE) and no response was received. It was thereafter transferred to Govt. of AJK for implementation of Project through public private partnership. The Govt. of AJK on 16.9.2009 and in April 2010 requested WAPDA to execute a MOU to implement the Project as a joint venture on terms mutually agreed upon. AJK Govt. has requested WAPDA to prepare feasibility and detailed engineering of this project.
- WAPDA Authority accorded approval for taking up project implementation under Public Private Partnership mode after completing all the codel formalities with Government of Pakistan and Government of AJK.

# **GULPUR HYDROPOWER PROJECT**

## **LOCATION**

Gulpur-AJK.

## **SALIENT FEATURES**

River Poonch

Power 100 MW

Energy 475 GWh

## **ENVIRONMENTAL IMPACT**

No adverse environmental impact

## **KOTLI HYDROPOWER PROJECT**

## **LOCATION**

The project is located on Punch River near Kotli in AJK. The project area is accessible from along Punch River Mangla Dam and from Muzaffarabad via Bagh.

## **FEATURES**

Installed Capacity 100 MW

Gross Head 10 m

Design Discharge 135 m<sup>3</sup>/sec

Mean Annual Energy 465 million KWh

**BENEFITS** Cheaper power to National Grid

#### **ENVIRONMENTAL IMPACT**

- No adverse environmental impact
- Run of River project

# TRANSMISSION SCHEME FOR DISPERSAL OF POWER FROM NEELUM-JHELUM HYDROELECTRIC PROJECT

Neelum-Jhelum Hydroelectric Project has a generation capacity of 969 MW and it is expected to be commissioned by year 2016. The location of Neelum-Jhelum Hydroelectric Project is on Neelum River. The 500 kV Transmission Scheme for Dispersal of Power from Neelum-Jhelum Hydroelectric Project to Gujranwala the major load centers in the National Grid is envisaged as under:

 500 kV Transmission Lines from Neelum-Jhelum Hydroelectric Project to 500 kV Ghakkar Grid Station, Gujranwala

The estimated cost of the above Power Dispersal Scheme for Neelum-Jhelum Hydroelectric Project is about US\$ 225 million.

## ULTRA MEGA POWER PROJECT/PARK

- Ultra Mega Power Project is aimed to generate Power through Private Entrepreneurs by imported Coal, Synthetic Gas, LNG & other fuel sources. The desired infrastructure will be developed by GoP through WAPDA where as the power plants will be installed by Private Entrepreneur. The Power will be dispersed through National Transmission and Despatch Company (NTDC).
- GoP may undertake detailed consultation process with various stakeholders
- Large scale capacity additions needed to address the country's poverty alleviation agenda
- Economies of scale and competitive bidding expected to benefit consumers through lower tariffs
- GoP may stipulate use of supercritical technology because it results in lower carbon emissions
- Coastal area of Pakistan near Karachi will be selected for the first UMPP to be awarded in near future. The Power will be dispersed through National Transmission and Despatch Company (NTDC).
- Project will sell competitively-priced power and provide affordable energy to consumers
- Growth in port and power transmission capacity will further create infrastructure and employment opportunity for the country
- GoP may make a comprehensive assessment of Pakistan's future energy needs and alternatives for energy supply. Access to electricity is essential for reduction in poverty and improved health, education and economic development

## REHABILITATION OF MANGLA HYDEL POWER STATION

Mangla Dam Project completed in 1967 is located on River Jhelum at about 120 Km from Capital Islamabad. The Power House was completed in four stages, the initial phase comprising of four units of 100 MW each was completed in 1967~1969. The first extension of Units 5~6 (2X100 MW) was completed in 1974 while second extension comprising units 7~8(2X100 MW) was completed in 1981. The project attained its maximum capacity of 1000MW with the final extension of units 9&10(2X100 MW) in 1993-94. During high reservoir level period, Mangla is able to generate 1150 MW against the rated capacity of 1000MW due to permissible over loading of 15%.



Since the reservoir capacity had reduced to 4.674 MAF from 5.88 MAF due to sediment deposition, raising of Mangla Dam by 30 ft. was taken in hand which has now completed. The Project will provide additional water storage of 2.88 MAF, increase water head by 30 ft and power generation of 644 GWh per annum and further flood alleviation.

In the light of increase in aforesaid parameters, WAPDA intends to carry out a Feasibility Study for Upgradation & Refurbishment of the old Generating Units and Allied Equipment of Mangla Power Station to ensure their optimized, reliable and sustainable operation in the Post Raised Mangla Dam Scenario. Electrical & Mechanical Equipment of the existing units after having spent 30 years or more of their useful lives have deteriorated due to aging effects resulting in reduction of efficiency and dependability.


The intended Feasibility Study is aimed to assess the present operating conditions of existing Civil Structures & Plant Machinery, Study of various options of Refurbishment of Electrical & Mechanical Equipment and to recommend the most viable option for Up-gradation / Refurbishment of Power House Generating Units for achieving optimum benefits as a result of enhanced water availability and increased head after Mangla Dam Raising.

Total cost of the Project is roughly estimated to be US \$ 300 to 500 Million. However, better Cost Estimation of the project will be available after completion of the above study. USAID and JICA have shown interest to finance the subject Project.

- i) Seven Consulting Firms / JVs were short-listed on the basis of their EOIs, invited by WAPDA for the above Task. Requests for Proposals (RFP) were issued to short-listed Consulting Firms / JVs on 05-12-2009 with last date of submission as 17-02-2010. Six Consulting Firms/JVs submitted their Proposals within due date. Initial Technical Evaluation of the Proposals were carried out and sent to Standing Committee. Authority considered the final evaluation report of the Standing Committee in its meeting on 10<sup>th</sup> November, 2010 and accorded approval for the technical ranking.
- ii) Financial Proposal was opened on 06-12-2010. Evaluation of the Proposal is in progress.

## REHABILITATION OF TARBELA HYDEL POWER STATION

WAPDA operates Tarbela Hydroelectric Power Station having total installed capacity of 3478 MW from 14 Generating Units installed on three Power Tunnels. The plant is capable to deliver upto 3700 MW during high flow months of summer but sometimes fails to reach its maximum capacity due to the several reasons e.g. Generator windings for Units 1, 3 & 4 (175 MW each) have developed problems due to aging; there is shortage of essential spare parts for extensive maintenance of Generating Units, and maintenance skills are deficient due to lack of training.



An assistance agreement for implementation of Emergency Supplemental Funding has been concurred between Government of Pakistan through Ministry of Water & Power and USAID. The Implementation Letter (IL) dated January 13, 2010 commits an amount of US\$16.5 million for carrying out a program to support the Project Funding which will be provided through Fixed Price Reimbursement Agreement (FPRA) signed with WAPDA. The activity is estimated to be completed within 24 months (Completion date: 31-12-2011).

Accordingly, WAPDA has planned to implement Repair & Maintenance program which includes replacement of old Class-B Winding of Generators 1, 3 & 4 etc. with the latest Class-F Winding which will enhance output of these machines under overload conditions by about 85 MW and additional energy generation of 192 GWh per year. Reliability of the Power Plant is also likely to increase due to replacement/upgradation of some old systems. The work is in progress for rehabilitation of Tarbela Hydel Power Station with help of USAID.

## REHABILITATION OF WARSAK HYDEL POWER STATION

Warsak Hydel Power Station is located on River Kabul at 30 KM in North – West of Peshawar. The Project was completed under Colombo Plan under two phases and financed by Canadian government. The first phase completed in 1960 consisted of construction of Dam, irrigation tunnels and installation of four power generating units, each of 40 MW capacity with 132 KV transmission system which was completed in 1960. Two additional generating units each of 41.48 MW capacity were added in 1980-81 in the second phase. The total installed capacity of the station thus became nearly 243 MW.

WAPDA intends to carry out a Feasibility Study for Rehabilitation, Up-gradation & Modernization of Electrical & Mechanical Equipment of Warsak Hydroelectric Power Station to



ensure its reliable and sustainable operation at the total installed capacity of 243 MW. The Electrical & Mechanical Equipment of the existing units having spent 50 years (Units 1~4) and 30 years (Units 5~6) of their useful lives, have deteriorated due to aging effects resulting in reduction of reliability and dependability.

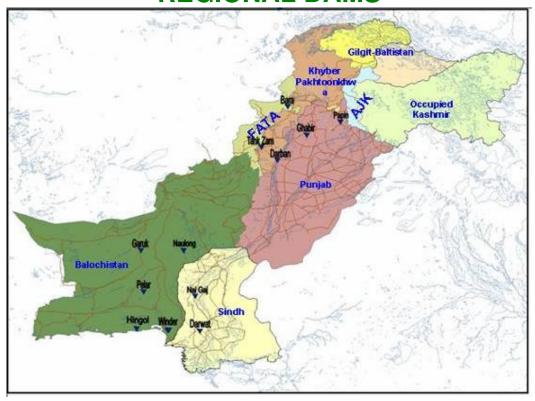
The intended Feasibility Study is aimed to study and determine viable solutions and required Works for Rehabilitation, Up-gradation and Modernization of old E&M Equipment, recommend necessary remedial measures to overcome the defects in Civil Structures and to carry out Sedimentation Management Studies. Further, preparation of Detail Design, Tender Documents and PC-I for Warsak Rehabilitation Project (Phase-II) will also be a part of the required Consultancy Services.

WAPDA approached Canadian High Commission Islamabad through EAD to seek Financial Assistance from CIDA as was done earlier for the first phase of Warsak Rehabilitation Project (1996~2006). But CIDA showed inability to provide any funding for the proposed Rehabilitation scheme. WAPDA then requested EAD on 22.12.2009 to approach JICA, KFW, ADB, IDB or any other Financing Agency to provide Funds for the Subject Project.

Economic Affairs Division has forwarded above request of WAPDA to Asian Development Bank. In response ADB demanded a Concept Note of the Project from WAPDA which has been provided. Approximate cost of the Project is US \$ 200 to 300 Million.

- i) Seven Consulting Firms / Joint Ventures were short-listed on the basis of their EOIs, invited by WAPDA for the above Task. Request for Proposals (RFP) were issued to short-listed Consulting Firms / JVs on 23-01-2010 with last date of submission as 17th February, 2010. Four Consulting Firms / JVs have submitted their Proposals within due date. Initial technical evaluation of these proposals was carried out and sent to Standing Committee on 24-06-2010 for Review and arranging approval of Authority for the Technical Ranking and opening of Financial Proposal. Authority considered the final evaluation report of the Standing Committee in its meeting on 10<sup>th</sup> November, 2010 and accorded approval for the technical ranking.
- ii) Financial Proposal was opened on 06-12-2010. Evaluation is in progress.

# **REGIONAL DAMS**



# 32 SMALL/MEDIUM DAMS IN PAKISTAN PHASE-I – (2009-2013)

BALOCHISTAN		Khyber Pakhtunkhwa					
<ul> <li>Winder Dam – (0.3 MW)</li> </ul>	US\$ 146 M	Daraban Zam Dam – (0.75 MW)	US\$ 69 M				
<ul> <li>Naulong Dam – (4.4 MW)</li> </ul>	US\$ 376 M	<ul> <li>Tank Zam Dam – (25.5 MW)</li> </ul>	US\$ 234 M				
<ul> <li>Hingol Dam – (3.5 MW)</li> </ul>	US\$ 311 M	<ul> <li>Bara Dam – (5.8 MW)</li> </ul>	US\$ 167 M				
<ul> <li>Garuk Dam – (0.3 MW)</li> </ul>	US\$ 21 M	·					
<ul> <li>Pelar Dam – (0.3 MW)</li> </ul>	US\$ 20 M						
<u>SINDH</u>		<u>PUNJAB</u>					
<ul> <li>Nai Gaj Dam – (4.2 MW)</li> </ul>	US\$ 331 M	<ul> <li>Ghabir Dam – (0.15 MW)</li> </ul>	US\$ 120 M				
<ul> <li>Darawat Dam – (0.45 MW)</li> </ul>	US\$ 213 M	<ul> <li>Papin Dam – (0.2 MW)</li> </ul>	US\$ 101 M				
Phase-I - Estimated Cost = US\$ 2109 Million							

PHASE-II - (2010-2014)

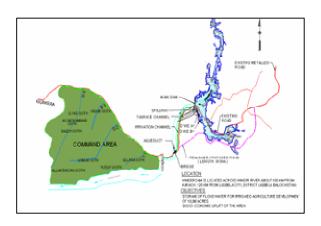
BALOCHISTAN	KHYBER PAKHTOONKHWA  Chaudwan Zam Dam Sheikh Haider Dam Chashmai Akor Dam Chowkas Dam Totakan Dam Kuhai Dam
SINDH  Salari Dam  Nali Dam  Khenji Dam  Naing Dam  Sita Dam Project  Upper Makhi Dam	PUNJAB      Kot Fateh Dam     Mujahid Dam     Lawa Dam     Mohra Shera Dam     Jamalwal Dam
Phase-II – Estimated	l Cost = US\$ 477 Million

US\$ = Rs.85

## WINDER DAM PROJECT

#### **LOCATION**

Across Winder River about 100 Km from Karachi in District Lasbela, Balochistan.



#### **SALIENT FEATURES**

Type of the Dam Earth Core Rockfill Dam (ECRD)

Height of Dam 102 FT

Length of Dam 1696 FT

Gross Storage 36,484 AF

Mean Annual Runoff 40,365 AF

Culturable Command Area 10,000 Acres

Cropped Area 20,000 Acres

Cropping Intensity 200%

Hydropower Generation 300 KW

Construction Period 03 Years

Cost of the Project Rs.12.412 Billion

EIRR 12.41%

- The Project was approved by ECNEC in its meeting held on September 3, 2009.
- Ground Breaking Ceremony was graced by the President of Pakistan on January 1, 2010.
- Revised PC-1 amounting to Rs. 12.412 Billion cleared by CDWP in its meeting held on June 29, 2010
- Letter of Acceptance issued to Techno Engineering-RSWI JV on February 15, 2010.
- The contractor is being mobilized.

## **DARWAT DAM PROJECT**

#### **LOCATION**

It is located near village Jhangri, District Jamshoro, about 20 kms from Super Highway (Lower Kohistan).



#### SALIENT FEATURES

Height of Dam
Gross Storage
Live Storage
Cultivable Command Area
Cropped Area
Cropping Intensity
Hydropower Generation
Cost of the Project
EIRR

118 FT 121,790 AF 87,264 AF 25,000 Acres 50,000 Acres 200% 450 MW Rs.18.085 Billion 15.89 %

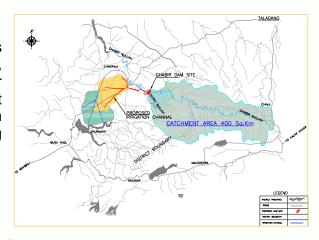
## **STATUS**

- PC-I amounting to Rs. 3.175 Billion approved by ECNEC in its meeting held on September 3, 2009.
- Revised PC-1 amounting to Rs. 18.085 Billion cleared by CDWP in its meeting held on June 29, 2010 for approval of ECNEC
- Ground Breaking Ceremony was graced by the President of Pakistan on January 2, 2010.
- Letter of Acceptance issued to M/s Sinohydro-MAJ JV on February 15, 2010.
- The Contractor mobilized to site w.e.f June 30, 2010.
- Contractor started construction of site camps, soil investigations. Completed the topographic survey of Dam Axis, Spillway and the topographic survey of command area.

## **GHABIR DAM PROJECT**

#### **LOCATION**

The Ghabir Dam project is proposed across the Ghabir River, a tributary of Soan River, little upstream of confluence of Ghabir River and Churi Khas a tributary of Ghabir River. It is located 9 km from village Danda Shah Bilawal and about 60 km from Talagang Mianwali Road.



#### **SALIENT FEATURES**

Type of Dam
Height of Dam
Length of Dam
Catchment Area
Mean Annual Flow
Gross Storage Capacity
Live storage Capacity
Reservoir Area
Spillway Design Flood
Cultivable Command Area
Cropped Area
Cropping Intensity
Power Generation
Cost of the Project
EIRR

Earth Core Rock fill Dam 138 FT 3,117 FT 161 Sq. Miles 38,428 AF 66,200 AF 26,000 AF 1,544 Acres 47,675 Cusecs 15,000 Acres 30,000 Acres 200% 150 KW

Rs.10.184 Billion

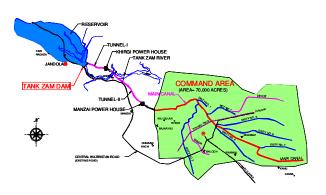
13.60%

## **STATUS**

- The Project was approved by ECNEC on Sept. 03, 2009.
- Ground Breaking graced by the President of Pakistan on January 21, 2010.
- Revised PC-I amounting to Rs. 10.184 billion cleared by CDWP in its meeting held on June 29, 2010 approval of ECNEC.
- Bids for construction opened on January 05, 2010. Five Firms submitted bids (M/s.Sinohydro-MAJ JV, M/s.Dongfang Electric Corporation-Technical Associates-Habib Construction JV, M/s.Xinjiang Beixin-Matracon JV, M/s.NEIE-LAC-JV, M/s.CWE).
- Letter of acceptance issued to M/s Dong Fang-Technical Assiciates and Habib Construction JV at a contract price of Rs.6.048 billion.
- The Contract agreement is in process for signing.
- The Contractor is being mobilized.

## TANK ZAM DAM PROJECT

The proposed Tank Zam Dam is situated across Tank Zam River near Hinis Tangi about 30 miles from D.I. Khan of North West Frontier Province (Khyber Pakhtunkhwa).



#### **Objectives**

Socio-Economic uplift of the remote areas and women emancipation.

#### **Benefits**

Storage of flood water for:

Irrigated agriculture development with high efficiency irrigation system for optimal use of land and water resources.

- Hydro power generation.
- Flood mitigation.
- Fisheries development.
- Recreation.

#### **Main Dam**

•	Height of Dam	292 FT
•	Gross Storage	345,000 AF
•	Live Storage	289,000 AF
•	Cultivable Command Area	35,000 Acres
•	Cropped Area	70,000 Acres
•	Cropping Intensity	200%
•	Hydropower Generation	25.5 MW
•	Cost of the Project	Rs. 19.90 Billion
•	EIRR	14.03 %

- On the desire of Govt. of Khyber Pakhtunkhwa the project has been taken in Phase-I.
- WAPDA initiated Detailed Engineering Design and Tender Documents.
- PC-I prepared and under review for finalization.

## NAULONG STORAGE DAM PROJECT

#### **LOCATION**

The proposed Naulong Storage Dam Project is located on Mula river at Sunt about 30 Kms from Gandawa City in Tehsil and District Jhal Magsi of Balochistan.

#### **OBJECTIVES**

- i. Irrigation of 34,000 acres of land.
- ii. Hydropower Generation.
- iii. Flood Mitigation.

#### **SALIENT FEATURES**

Dam Type Earth fill
Dam Height 186 Ft.

Gross Storage 242,452 AF
Live Storage 200,000 AF
Command Area 47,000 Acres
Cropped Area 94,000 Acres

Cropping Intensity 200%

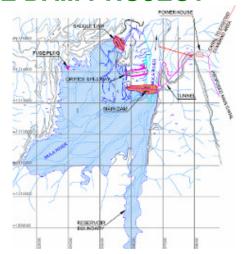
Power 4.4 MW

Annual Energy 26.6 GWh

Cost of the Project Rs.31.962 Billion

EIRR 12.2%

- The Project was approved by ECNEC in its meeting held on September 3, 2009.
- Revised PC-1 amounting to Rs. 31.962 Billion cleared by CDWP in its meeting held on June 29, 2010 for approval of ECNEC.
- Tenders for construction received and opened on April 17, 2010.
- Evaluation of Technical and Financial proposals in process.



## HINGOL DAM PROJECT

#### **LOCATION**

The dam site is located in District Lasbela across Hingol river in Balochistan Province at a distance of 260 Kms North West of Karachi and about 16 Kms North of Bridge across Hingol River on Makran Coastal Highway.

#### **OBJECTIVES**

- Irrigation of 100,000 acres of Balochistan.
- Hydropower generation of 3.5 MW.



#### **SALIENT FEATURES**

Dam Type
 Central Core Zoned Dam

Maximum Height / Length
 179 ft / 2,500 ft

Gross Storage 1,405,000 AF

Cultureable Command Area
 80,000 Acres

Cropped Area
 160,000 Acres

Cropping Intensity 200%

Installed capacity
 3.5 MW

Estimated Cost
 Rs.26.463 Billion

– EIRR 16.37%

- PC-I Proforma (New Site) cleared by CDWP in its meeting held on November 19, 2009 and cleared for approval of ECNEC.
- Detailed Engineering Design and Tender Documents of the New Site is in progress Studies of the Project (New Site) in progress, to be completed by January 2011.
- Construction bids invited on July 11, 2011.

## **GARUK DAM PROJECT**

Earth Core

26,000 Acres

## **LOCATION**

The dam is located about 47 KM South East of Kharan Town across Garuk River.

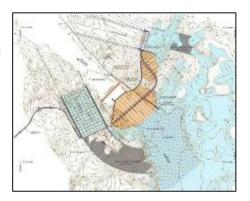
## **SALIENT FEATURES**

Type of Dam Rockfill Height of Dam 184 ft Length of Dam 2323 ft Reservoir Capacity 50,695 AF Cultivable Command Area 13000 Acres

Cropping Intensity 200%

Cost of the Project Rs1.790 Billion

**EIRR** 12.50%



## **STATUS**

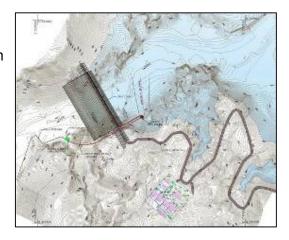
Cropped Area

- PC-I amounting to Rs. 1.790 Billion approved by ECNEC in its meeting held on September 3, 2009.
- Tenders for construction invited on August 17, 2011.

## **PELAR DAM PROJECT**

## **LOCATION**

The dam is located About 160 KM from Awaran Town in District Awaran.



## **SALIENT FEATURES**

Type of Dam Height of Dam Reservoir Capacity Cultivable Command Area Cropped Area Cropping Intensity Power Generation Cost of the Project

**EIRR** 

**Concrete Gravity** 132 ft 66,900 AF 8,000 Acres 16,000 Acres 200% 300 KW

Rs.1.692 Billion 14.18%

## **STATUS**

- PC-I amounting to Rs. 1.692 Billion approved by ECNEC in its meeting held on September 3, 2009.
- Tenders for construction invited on August 24, 2011.

## **NAI GAJ DAM PROJECT**

#### **LOCATION**

The Nai Gaj Dam Project is envisaged to be located on Gaj River about 0.5 miles west of Gaj Inspection Bunglaw in district Dadu of Sindh Province.



#### **SALIENT FEATURES**

Dam Type Earth Core Rock Fill Dam

Height of Dam 194 ft

Gross Storage Capacity 300,000 AF

Dead Storage Capacity 140,000 AF

Live Storage Capacity 160,000 AF

Culturable Command Area 40,000 Acres

Cropped Area 80,000 Acres

Cropping Intensity 200% Installed Capacity 4.2 MW

Estimated Cost Rs.28.153 Billion

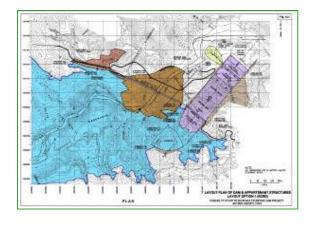
EIRR 13.18%

- PC-I amounting to Rs. 16.924 Billion approved by ECNEC in its meeting held on September 3, 2009.
- Revised PC-1 amounting to Rs. 28.153 Billion submitted to Ministry of Water & Power for arranging approval of ECNEC
- Letter of Acceptance issued to NEIE-SMADB-LILLY-RMS JV on 13 January, 2011.

## **BARA DAM PROJECT**

#### 1. Location

The proposed dam is located across Bara River at the confluence of Mastura River in Khyber Agency, FATA, KHYBER PAKHTUNKHWA



# 2. Objectives of the **Project**

- iv. Assured irrigation supplies to the existing irrigation schemes.
- v. Hydropower generation
- vi. Water supply.
- vii. Socio-economic uplift viii. Women emancipation.

#### **SALIENT FEATURES**

Type Earth core Rock fill

Height of Dam 302 Ft Length of Dam 1477 Ft

Gross storage Capacity 85,363Acres ft
Reservoir Capacity 85363 AF
Command Area 41,729 Acres
Cropped Area 83,498 Acres

Cropping Intensity 200% Power 5.8 MW

Cost of the Project Rs.14.208 Billion

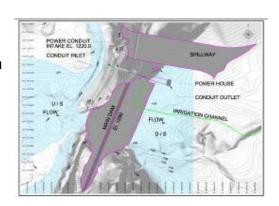
EIRR 15.25%

- The Project was approved by ECNEC in its meeting held on September 3, 2009.
- Updated PC-1 amounting to Rs. 5.828 Billion prepared and under Review for approval of ECNEC
- Tenders for construction invited on July 27, 2011.

## **DARABAN DAM PROJECT**

## **LOCATION**

The dam is located on Khora River near existing Zam Burg Tower, 69 KM South West of D.I Khan.



## SALIENT FEATURES

Type of Dam Earth Core Rock fill

Height of Dam 154 FT Length of Dam 1426 FT

Catchment Area 410 Sq. Miles

Mean Annual Flow 50,274 AF

Gross Storage 69,739 Acres

Cultivable Command Area 15,000 Acres

Cropped Area 30,000 Acres

Cropping Intensity 200%

Cost of the Project Rs.5.828 Billion

EIRR 12.7%

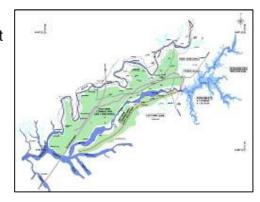
## **STATUS**

- The Project was approved by ECNEC in its meeting held on September 3, 2009.
- Updated PC-1 amounting to Rs. 5.828 Billion prepared and under Review for approval of ECNEC
- Tenders for construction received on July 20, 2010.
- M/s. DESCON Engineering submitted the bid. Evaluation of bid is under process.

## PAPIN DAM PROJECT

## **LOCATION**

The dam is located on Wadala Kas at a distance of about 22 KM on Rawat Dhudhial road in District Rawalpindi.



## SALIENT FEATURES

Type of Dam Concrete Gravity

Height of Dam 105 FT Length of Dam 460 FT

Catchment Area 417 Sq. Km Mean Annual Flow 136,426 AF **Gross Storage Capacity** 89,600 AF Live Storage 48,600 AF Reservoir Area 2,790 Acres Design Flood 46,900 Cusecs Cultivable Command Area 18,000 Acres Cropped Area 36,000 Acres

Cropping Intensity 200%
Installed Capacity 200 KW

Cost of the Project Rs.8.609 Billion

EIRR 19.95%

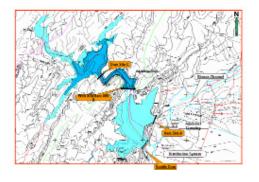
## **STATUS**

- PC-I approved by ECNEC on September 3, 2009. Updated PC-I amounting to Rs. 8.609
   Billion submitted to Ministry of Water & Power for approval of ECNEC.
- Tenders for construction invited on July 20, 2011.

## **SUKLEJI DAM PROJECT**

#### Location

The proposed Dam is located across Sukleji river about 7 Km west of Shoran, Tehsil Sunny of Bolan District in Kachhi Plain of Balochistan



#### **Salient Features**

Dam Height
Dame Length
Gross Storage Capacity
Canal Capacity
Command Area
Power Generation

#### **Status**

- PC-II Proforma (Rs. 38.603 million) for Feasibility Study, Detailed Engineering Design & Tender Documents was approved by DDWP on Oct. 10, 2005.
- Inception report received from the Consultants in August 2006.
- The Consultants concluded that the dam at site A is not technically feasible and recommended to carryout the studies at site X.
- PC-II for carrying out the studies at Site C is under preparation.
- Consultants M/s. BARQAAB along with WAPDA Engineers visited the site on June 10-14, 2008 and will submit their report on Site-C shortly.

# TREATMENT OF EFFLUENT WATER OF RBOD (PILOT PROJECT)

- WAPDA in line with the directives of the President of Pakistan in October 2009, engaged M/s EASE-PAK Consultants to carryout the detailed feasibility study with a completion period of six months.
- The Consultants have submitted the draft feasibility study which is under review with WAPDA.
- The initial findings are:
  - The project is technically feasible, economically viable and environment friendly.
  - In-situ analysis of effluent through Prototype plant is planned to authenticate the exact quantity of recoverable salts.
  - The Prototype laboratory plant has been shifted from USA and is functioning on Site since 15th May, 2010.
  - The RBOD effluent must be used as such or after treatment for drinking, agriculture, fishery or other economical uses.
  - The excess quantity of Parameters like calcium carbonate, magnesium make effluent harder which is hazardous for irrigation. After Treatment, excess quantity of calcium carbonate and magnesium shall be removed.

#### FLOWS AND QUALITY IN RBOD (RD + 93 MNV DRAIN)

SEASON	FLOWS (cfs)	Total Dissolved Solids (PPM)	Sodium Adsorption Ratio (SAR)	Residual sodium Carbonate (RSC)	
Kharif	1145	690 – 1900	6-9	0	
Rabi	198	1910 – 8360	7-16	0	

Useable Flows = 28% (376 cfs)

Marginal Flows = 23% (309 cfs)

Hazardous Flows = 49% (658 cfs)

Treatment Plants to be Installed = 5 Nos. (40 cfs each)

#### **Benefits of Pilot Project**

40 cfs of water after treatment will irrigate upto 10,000 acres of barren land

Project Base Cost. Rs.3891 M = Project Revenues (Annual) Rs. 644 M = Project O&M Cost (Annual) Rs. 237 M = Project Life 30 years = Benefit Cost Ratio 1.18:1 = **EIRR** = 15.06 %

#### **Total Project:**

Total additional water available after treatment
 Additional area to be irrigated
 Net annual benefits (Revenue)
 Cost of one plant of 40 cfs (Pilot Project)
 Cost of five plants of 40 cfs each
 985,000 AF
 350,000 Acres
 Rs13.227 Billion
 Rs2 Billion/US\$ 24 Million
 Rs10 Billion/US 120 Million

This project is submitted for the US Assistance under FODP for 05 Plants of 40 cfs for treatment of effluent water for drinking, agriculture, fishing and other economic uses.

## CANAL LINING

Canals / Distributaries Lining – 11% lined (5100 km out of 46,400 km length)

#### **Proposed Lining of Canals (Sindh)**

16500 Cusec Rohri Canal 335 km 5738 Cusec Dadu Canal 212 km Rice Canal 132 km 13770 Cusec

#### **Benefits**

- Saving of 2881 cusecs (5700 AF per day) can irrigate an additional area of 0.492 MA
- Agriculture benefits of Rs11.305 billion per year from saving of canal water seepage
- Reduction in water-logging
- Increase in yields and increase in conveyance efficiency
- Provision of extra jobs and contribution to enhancing per capita income.

#### **COST / BENEFITS OF THE PROJECT**

CANALS \ CCA (M Acres)	LENGTH MILES	DISCHARGE CUSEC	SAVINGS CUSEC	ADDITIONAL AREA ACRES		Cost of Lining (Rs. In Billion)
ROHRI CANAL / 2.46	208.0	16,500	1736	520,800	9912	135
DADU CANAL / 0.48	131.5	13,600	755	226,499	5104	65
RICE CANAL / 0.47	82.0	5,600	777	39,072	354	52
TOTAL / 3.41	421.5 648.5 km	35,700	3,268*	786,371 HEIS (1,258,193)	15,370**	252***

<sup>\* 9.1%</sup> of total discharge

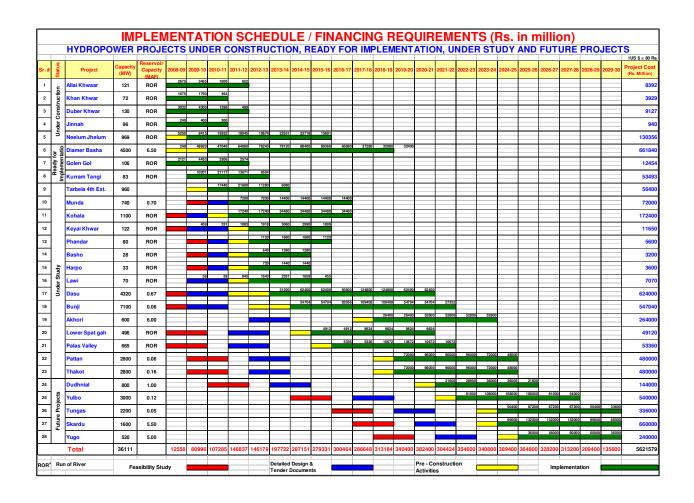
#### **STATUS**

- A team of M/s Huesker Germany, headed by Mr. Christoph Hessing arrived in Pakistan on April 14,2010 and visited Sukkur Barrage and three canals on April 15-16,2010.
- M/s. Huesker Germany confirmed after site visit that lining under flowing water is technically feasible using Incomat material.
- Pilot Project of 5km length at Rohri Canal from rd 135 to RD 150 (26 miles d/s of Sukkar Barrage) to be implemented before taking up entire project.
- M/s. Huesker have agreed to take-up pilot project and start the work within two months time.
- PC-I for Pilot project is to be completed by June 30, 2010 costing Rs.2,413 million for 5 km.
- Pilot Project to be implemented in 9 months.
- Rs2.5 Billion / US\$ 30 Million Cost of Pilot Project
- Cost of Total Project Rs252 Billion/ US\$ 3,000 Million
- = **=** Total Rs.254.5 Billion/US\$ 3,030 Million

Pilot Project/Main Project in submitted for German Assistance in the field of Lining of Canal and Transfer of technology of the production/local manufacturing of **INCOMAT Material produced by M/s HUESKER Germany** 

<sup>\*\*</sup>Rs768 billion in 50 years life

<sup>\*\*\*</sup>Rs 388.6 M / km



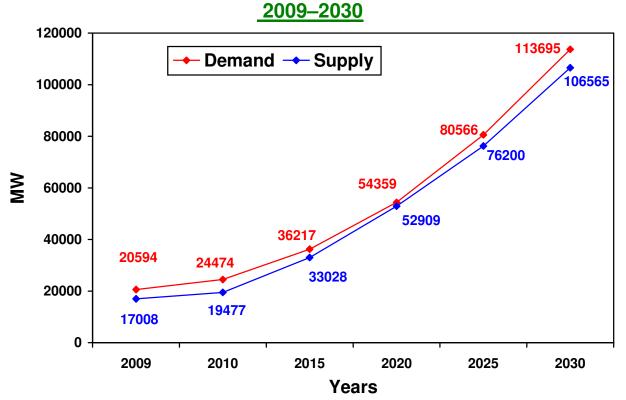
## **EXISTING INSTALLED GENERATION CAPACITY**

	Installed	Derated/	Availability (MW)		
Type of Generation	Capacity (MW)	Dependable Capacity (MW)	Summer	Winter	
WAPDA Hydro	6444	6444	6250	2300	
GENCOs	4829	3580	2780	3222	
IPPs (incl Nuclear)	7911	7695	5750	6900	
Rental	62	60	60	60	
Total	19246	17779	14840	12482	

# MAXIMUM ELECTRICITY SHORTAGES

SUMMER 5022 MW WINTER 2469 MW

# PEAK DEMAND PROJECTIONS\* (WHOLE COUNTRY)



<sup>\*</sup>Projected demand includes captive power also. Average growth rate is expected to be about 8%

# **DEMAND FORECAST** (2009 - 2030)

#### MW

Fiscal Years		2009	2010	2015	2016	2020	2025	2030
Net Dependable	MW	17008	19477	33028	36560	52909	76200	106565
Capability	Growth Rate	9%	15%	9%	11%	10%	8%	8%
Peak Demand	MW	20594	24474	36217	40555	54359	80566	113695
T can bemand	Growth Rate	7%	9%	8%	8%	9%	8%	7%
Surplus/ Deficits		-3586	-2876	324	1147	4066	4031	5087